

## FINAL ENVIRONMENTAL REPORT

for the

Strategic Environmental Assessment for the Cross Border Cooperation Programme between Hungary and Serbia in the Programming Period 2021-2027



PREPARED BY: Grants Europe Consulting Kft.

1055 Budapest, Balassi Bálint utca 25.

Tel.: +36 1 319-1790 Fax.: +36 1 319-1381

Website: <u>www.grantseurope.eu</u>

CONTRACTING AUTHORITY: Széchenyi Programme Office Nonprofit LLC

(HU-SRB Joint Secretariat)

2 Szép Street, 4th Floor, 1053 Budapest

TITLE OF THE CONTRACT: Preparation of the Strategic Environmental

Assessment for the Cross-Border Cooperation Programme between Hungary and Serbia in the

2021-2027 Programming Period

**REFERENCE NUMBER:** 31ST-2021SRB



## **TABLE OF CONTENTS**

1.			MAIN CHARACTERISTICS OF THE STRATEGIC ENVIRONMENTAL ASSESSMENT	4
2	1.1.		Objective of the strategic environmental assessment	4
_	1.2.		SEA process and its relationship with the Interreg VI-A IPA Hungary Serbia for the period 2 2027	
2	1.3.		Incorporation of comments and proposals made during the SEA process	6
2.			MAIN CHARACTERISTICS OF THE INTERREG VI-A IPA HUNGARY SERBIA FOR THE PERIOD 2027	_
2	2.1.		The analysed territory	
2	2.2.		Main objectives and actions of the Programme	8
ž	2.3.		Relationship with other relevant plans programmes, and environmental protection object established in these documents	
	2.4.		Internal consistency of the programme document	
-		2 4 1	Contradictions between Chapter 1 and Chapter 2 of the programme documents	
			Internal consistency of the programme document	
3.			Current state of the environment in the Programme Area and the likely evolution there	
			without implementation of the Programme	17
3	3.1.		The environmental characteristics of the areas which are likely to be affected by the progr	ramme
			objectives	17
		3.1.1.	Landscape structure	17
			Soil conditions	
		3.1.3.	Water resources, river basins, water management	19
			Natural values, protected areas, biodiversity	
			Cultural heritage	
			Climate characteristics, the impacts of climate change	
			Natural resources, energy potentials	
		3.1.8.	Waste management	23
ŝ	3.2.		Relevant environmental conflicts and problems	23
į	3.3.		Likely evolution of the environment without implementation of the Programme	24
4.			Likely environmental effects of programme implementation	25
4	4.1.		Potential impacts on environmental systems	25
		4.1.1.	Soil	25
		4.1.2.	Air	27
		4.1.3.	Noise and vibration	29
		4.1.4.	Surface waters and groundwater	30
			Biodiversity, flora, fauna, habitats, Natura 2000 territories, nature reserves	
			Climate	
		4.1.7.	Built environment, landscape, settlement surroundings, and cultural heritage	40
		4.1.8.	Human health, and quality of life	42



	4.1.9.	Environmental consciousness	45
	4.2.	Summary of environmental impacts	46
5.		Recommended measures to protect environment, guidelines for lower hierarchy levels	50
6.		Assessment of the monitoring system	52
7.		Non-technical summary	53
	Main charac	teristics of Programme	53
	Current envi	ronmental conflicts and problems in programme area and the likely evolution thereof without implementation of the programme	
	Likely enviro	nmental effects of programme implementation	55
	Recommend	ed measures to protect environment, guidelines for lower hierarchy levels	58
An	nex I.: Comr	nents received to the Draft version of the Environmental Report	60
Lis	ST OF FIGI	JRES	
Fig	ure 1: Relati	onship between the SEA and programme development processes	5
_		nalysed territory of the Interreg VI-A IPA Hungary Serbia for the period 2021-2027	
_		ention logic of the Programme	
		ionship between actions of the Programme and objectives of EU-level, national and reg	
		ant from an environmental point of view	
_	•	gies of actions from an environmental point of view	
_		o- and mesoregions in the border region	
_		ater network of the study area	
гıg	ure 8: Enviro	nmental impacts of the actions in the Programme	48



# 1. MAIN CHARACTERISTICS OF THE STRATEGIC ENVIRONMENTAL ASSESSMENT

## 1.1. Objective of the strategic environmental assessment

In accordance with *Directive 2001/42/EC of the European Parliament and of the Council on the assessment of the effects of certain plans and programmes on the environment,* main objectives of the strategic environmental assessment (hereinafter: SEA) are as follows:

- to identify the existing environmental problems relevant to Interreg VI-A IPA Hungary Serbia for the period 2021-2027 (hereinafter: Programme),
- to examine the coherence of Programme with environmental and sustainable development policies on EU, national and regional level.
- assessing the potential environmental effects of the Programme, by giving an overview of the possible favourable and unfavourable environmental impacts,
- formulate recommendations to prevent, reduce and as fully as possible offset any significant adverse effects on the environment of implementing the Programme,
- to enhance the contribution of the Programme to sustainable development.

The strategic environmental assessment is an integral part of the programming process, but for reasons of transparency, the outcomes of the SEA are published in a consolidated Environmental Report. However, although the Environmental Report is the main outcome of the environmental assessment, its most important goal is the continuous support of the process of Programme development.

## 1.2. SEA process and its relationship with the Interreg VI-A IPA Hungary Serbia for the period 2021-2027

As mentioned above, most important goal of SEA is the effective support for programme development process. To achieve it, the SEA schedule has been aligned with the programming schedule to allow for effective communication between expert teams responsible for development of the Programme and SEA and to support the integration of environmental considerations into the Programme. The SEA experts formulated recommendations throughout the drafting of Chapter 2 of the Programme in an interactive way, maintaining close contact with the expert team responsible for planning during the whole SEA process.



The environmental report as outcome of the SEA process (this document) has been launched for public consultation parallel with the Programme. This enables the interpretation of proposals set in the environmental report, as well as the incorporation of proposed amendments made to environmental report into the text of the Programme.

Finally, the environmental report will be approved as an integrated part of the Programme by the Programming Committee and by the Governments of both Participating Countries.

The figure below shows the relationship between the SEA and programme development processes.

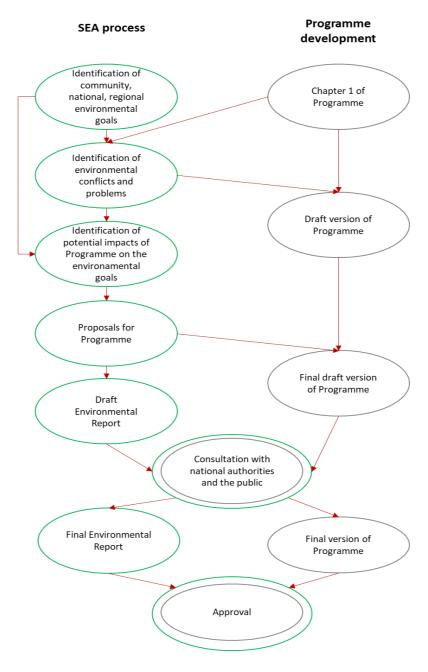


Figure 1: Relationship between the SEA and programme development processes



## 1.3. Incorporation of comments and proposals made during the SEA process

The environmental assessment was carried out in parallel with the preparation of the Programme, thus providing an opportunity to monitor the environmental aspects of different versions of the Programme and to comment on the impact of the amendments. As since the beginning of the planning process the Programme has included a number of development areas that result in the resolution of environmental conflicts (e.g. biodiversity protection, climate change adaptation), while not supporting polluting activities, the suggestions made by the SEA expert team have typically been for minor modifications (e.g. clarifications, extension of the scope of beneficiaries). Despite this, the good "environmental performance" of the Programme could of course be further improved. Our recommendations for improving the quantitative and qualitative protection of environmental elements and systems, mostly relevant to the implementation phase of the Programme, are set out in Chapter 5 of the evaluation report.

As part of the strategic environmental assessment the national authorities responsible for environmental protection and the public concerned have also been involved.

The environmental authorities have had the opportunity to be actively involved in the strategic assessment process on two occasions. On the first occasion, between 20 June 2021 and 20 July 2021, they could comment on the Scoping Report of the strategic environmental assessment in written form, following a direct request sent towards national / regional environmental authorities. On the second occasion, they have been invited to provide comments on the draft report summarising the findings of the environmental assessment between 16 August 2021 and 16 September 2021, following a similar procedure.

Parallel to the above consultation process, the draft version of the SEA report and all public documents related to the procedure have been published on the official website of Interreg-IPA CBC Hungary-Serbia (<a href="https://www.interreg-ipa-husrb.com">http://www.interreg-ipa-husrb.com</a>) and on the Hungarian website (<a href="https://www.palyazat.gov.hu">https://www.palyazat.gov.hu</a>) and open for public consultation from 16 August 2021 and 16 September 2021. They were published for comments on the website of the Ministry of European integration of Serbia (<a href="https://www.mei.gov.rs/srp/informacije/javni-pozivi">https://www.mei.gov.rs/srp/informacije/javni-pozivi</a>) as well.

A summary of the opinions and considerations received and the reasons for taking them into account in the preparation of the environmental assessment is summarised in Annex 1.



# 2. MAIN CHARACTERISTICS OF THE INTERREG VI-A IPA HUNGARY SERBIA FOR THE PERIOD 2021-2027

## 2.1. The analysed territory

The cooperation area of the Interreg VI-A IPA Hungary Serbia for the period 2021-2027 covers a territory of 34 335 km², homes for 2,76 million citizens.

The analysed area of the Programme on the Serbian side includes the following 7 districts, equivalent to NUTS 3 regions ('οκργr', Romanised: 'okrug'), of the Autonomous Province of Vojvodina, giving home to 1.86 million people altogether:

- RS121 Zapadnobački upravni okrug (West Bačka)
- RS122 Južnobanatski upravni okrug (South Banat)
- RS123 Južnobački upravni okrug (South Bačka)
- RS124 Severnobanatski upravni okrug (North Banat)
- RS125 Severnobački upravni okrug (North Bačka)
- RS126 Srednjobanatski upravni okrug (Central Banat)
- RS127 Sremski upravni okrug (Srem)

The analysed area of the Programme on the Hungarian side includes the following 2 NUTS 3 regions ('megye'), giving home to 0.90 million people altogether:

- HU331 Bács-Kiskun megye (Bács-Kiskun county)
- HU333 Csongrád-Csanád megye (Csongrád-Csanád county).



Figure 2: The analysed territory of the Interreg VI-A IPA Hungary Serbia for the period 2021-2027 (Source: Territorial analysis prepared by CESCI, 2020.)



## 2.2. Main objectives and actions of the Programme

The table below shows the intervention logic of the Programme.

Priority	Specific Objective	Action
	1.1 Climate change adaptation, risk prevention (SO 2.4)	1.1.1 Joint development, coordination and improvement of the cross-border risk prevention and disaster management systems 1.1.2 Joint actions aimed to reduce the impact of climate change, addressing natural phenomena occurring as a consequence of climate change
1. A greener Region		1.1.3 Joint awareness raising and educational activities on causes and consequences of climate change
Region	1.2 Biodivorsity	1.2.1 Joint activities which identify and contribute to the elimination of the cross-border pollution sources
	1.2 Biodiversity and reduced pollution (SO 2.7)	1.2.2 Joint initiatives for ensuring the sustainable development of natural areas
	p,	1.2.3 Joint awareness raising and educational activities on environmental and nature protection topics in the border region
	2.1 Education and lifelong learning (SO 4.2)	2.1.1 Lifelong learning for social inclusion, social cohesion and environmentally sustainable and healthy digitalization
2. Enhancing		2.1.2 Joint development of training, mentoring and outreach programs to combat and reverse early school leaving
the human		2.1.3 Joint development of vocational training
and cultural values		2.2.1 Development of joint tourism products with joint marketing management of these products
	2.2 Culture and tourism (SO 4.6)	2.2.2 Cultural cooperation
		2.2.3 Joint management of information for tourism and cultural purposes
	3.1 Harmonious neighbourly	3.1.1 Building up mutual trust, in particular by encouraging 'people to people' (P2P) actions
3. Cross- border institutional	relations through cooperation (Better cooperation governance, ISO1)	3.1.2 Actions supporting better cooperation governance
and civil cooperation	3.2 Border crossing management (A safer and more secure Europe, ISO2)	3.2.1 Capacity development of border crossing management and mobility

Figure 3: Intervention logic of the Programme (Source: own construction)



## 2.3. Relationship with other relevant plans programmes, and environmental protection objectives established in these documents

The environmental assessment also included an analysis on the relationship between actions of the Programme and objectives of EU-level, national and regional programmes relevant from an environmental point of view. We examined whether actions of Programme support, hinder, or do not affect the achievement of environmental or sustainability goals set in strategic documents. Please note that the analysis conducted included only objectives of strategies relevant in the programme area.

Results of the analysis are summarized in the table below.



			Specific Objectives						
Environmental and/or sustainability objectives of the documents	1.1.	1.2.	2.1.	2.2.	3.1.	3.2.			
EUROPEAN UNION									
European Green Deal									
Increasing the EU's climate ambition for 2030 and 2050	0	0	0	?	0	0			
Supplying clean, affordable and secure energy	0	0	0	0	0	0			
Mobilising industry for a clean and circular economy	0	0	0	0	0	0			
Building and renovating in an energy and resource efficient way	0	0	0	0	0	0			
A zero pollution ambition for a toxic-free environment	0	+	0	0	0	0			
Preserving and restoring ecosystems and biodiversity	+	+	0	0	0	0			
From "Farm to Fork": a fair, healthy and environmentally friendly food system	+	0	0	0	+	0			
Accelerating the shift to sustainable and smart mobilty	0	0	0	0	0	0			
8th Environmental Action Programme (proposal)			,						
Achieving the 2030 greenhouse gas emission reduction target and climate neutrality by 2050	0	0	0	?	0	0			
Enhancing adaptive capacity, strengthening resilience and reducing vulnerability to climate change	+	+	0	0	?	0			
Advancing towards a regenerative growth model, decoupling economic growth from resource use and environmental degradation, and accelerating the transition to a circular economy	0	+	0	0	0	0			
Pursuing a zero-pollution ambition, including for air, water and soil and protecting the health and well-being of Europeans	+	+	0	?	0	0			
Protecting, preserving and restoring biodiversity, and enhancing natural capital (notably air, water, soil, and forest, freshwater, wetland and marine ecosystems)	+	+	0	?	0	0			
Reducing environmental and climate pressures related to production and consumption (particularly in the areas of energy, industrial development, buildings and infrastructure, mobility and the food system)	+	+	0	0	0	0			
EU Biodiversity Strategy for 2030									
Bringing nature back to agricultural land	+	0	0	0	0	0			
Addressing land take and restoring soil ecosystems	+	+	0	0	0	0			
Increasing the quantity of forests and improving their health and resilience	+	+	0	0	0	0			
Win-win solutions for energy generation	0	0	0	0	0	0			
Restoring freshwater ecosystems	+	+	0	0	0	0			
Greening urban and peri-urban areas	0	0	0	0	+	0			
Reducing pollution	0	+	0	?	0	0			
Addressing invasive alien species	+	+	0	0	0	0			
Improving knowledge, education and skills	+	+	+	0	0	0			
Green Agenda for Western Balkan									
Climate action, including decarbonization, energy and mobility	0	0	0	?	0	?			
Circular economy, addressing in particular waste, recycling, sustainable production, and efficient use of resources	0	+	0	0	0	0			



	Specific Objectives							
Environmental and/or sustainability objectives of the documents	1.1.	1.2.	2.1.	2.2.	3.1.	3.2.		
Biodiversity, aiming to protect and restore the natural wealth of the region	+	+	0	0	0	0		
Fighting air, water, and soil pollution	0	+	0	?	0	0		
Sustainable food systems and rural areas	+	+	0	0	0	0		
HUNGARY								
National Framework Strategy on Sustainable Development of Hungary			1					
Natural resources: Biodiversity, renewable natural resources	+	+	0	?	0	0		
Natural resources: Reducing the environmental impact on human well-being	0	+	0	?	0	0		
Natural resources: Rational use of non-renewable natural resources	0	0	0	0	0	0		
National Development and Territorial Development Concept of Hungary								
Demographical change, healthy and renewable society	+	+	+	0	0	0		
Sustainable use of our natural resources, preservation of our values and protection of our environment	+	+	0	?	?	0		
Sustainable spatial structure based on regional potentials	+	0	0	?	?	+		
National Climate Change Strategy of Hungary								
Decarbonization	0	0	0	?	0	0		
Adaptation and preparation	+	+	0	0	0	0		
Ensuring a climate partnership	+	0	0	0	0	0		
National Energy and Climate Plan of Hungary								
Decarbonization	0	0	0	?	?	0		
Energy efficiency	0	0	0	0	?	0		
Energy security	0	0	0	0	0	0		
Research, innovation, and competitiveness	0	0	0	0	0	0		
National Water Strategy (Kvassay Jenő Plan) of Hungary								
Water retention to make better use of our waters	+	0	0	0	0	0		
Preventive flood and inland water protection	+	0	0	0	0	0		
Gradual improvement of water quality until good status / potential is reached	0	+	0	0	0	0		
High quality water utility service, implementation of rainwater management, with tolerable consumer load	+	+	0	0	0	0		
Improving the relationship between society and water (at individual, economic and decision-making levels)	+	+	0	0	0	0		
National Landscape Strategy of Hungary								
Landscape utilization based on landscape features	+	+	0	?	?	0		
Liveable landscape - liveable settlement - wise land use	+	+	0	?	+	0		
Increasing landscape identity	0	+	0	+	+	0		
National Tourism Development Strategy 2030 of Hungary								



		Specific Objectives					
Environmental and/or sustainability objectives of the documents	1.1.	1.2.	2.1.	2.2.	3.1.	3.2.	
The Kisfaludy Tourism Development Program: product and attraction development based on destination logic, basic infrastructure development	0	0	0	+	0	0	
Identity	0	0	0	+	+	0	
Territorial development program of Bács-Kiskun County 2021-2027							
Spatially balanced development of the Danube-Tisza Middle Plain, considering climate change	+	0	0	?	0	0	
Developments supporting the economic diversity of the Kecskemét district, focusing on infrastructure supporting the improvement of urban services and sustainable development	0	0	0	0	+	0	
Development of the Cross-Border Development Area based on cross-border cooperation	+	+	+	+	+	+	
Climate Change Strategy of Bács-Kiskun County							
GHG emission reduction from building sector by at least 20% by 2030 compared to 2015	0	0	0	0	0	0	
GHG emission reduction from transport sector by at least 50% by 2050 compared to 2015	0	0	0	?	0	0	
GHG emission reduction from agriculture by at least 50% by 2050 compared to 2015	0	0	0	0	0	0	
GHG emission reduction from waste management by at least 30% by 2030 compared to 2015	0	0	0	0	0	0	
To reduce the public health risks of climate change, at least 75% of the settlements of the county must have a heat alert and response plan by 2030.	0	0	0	0	0	0	
Health status of forests should at least reach the value for 2017 by 2030	+	+	0	0	0	0	
The average extent of the areas affected by drought damage in the period 2030-2035 should not exceed the average value for the period 2010-2015.	+	0	0	0	0	0	
In 2030, at least 30% of the county's building stock should consist of buildings built or renovated within 20 years.	0	0	0	0	0	0	
Increasing capacity of tourism by enforcing the principle of soft tourism	0	0	0	+	0	0	
Dissemination of knowledge related to climate-conscious consumption and lifestyle to at least half of the county's population by 2030.	+	+	0	0	0	0	
Territorial development program of Csongrád-Csanád County 2021-2027							
Regional and municipal technical level technical and social infrastructure that ensures a high quality of life and promotes local prosperity	0	0	0	0	+	0	
HOMOKHÁTSÁG - Strengthening landscape management and economic networks in Homokhátság mesoregion	+	0	0	0	+	0	
TISZA-MENTE – Development of a sustainable regional economy of the Tisza-side eco-corridor (Szeged-Csongrád axis)	+	+	+	0	0	0	
ENERGETIKA – Increasing energy use based on alternative energy sources and innovations, building regional-local energy management systems	0	0	0	0	0	0	
Climate change Strategy of Csongrád-Csanád County							
Reducing GHG emissions of transport sector	0	0	0	?	0	0	
Reducing GHG emissions of building sector	0	0	0	0	0	0	
Reducing GHG emissions of agriculture	0	0	0	0	0	0	
Reducing GHG emissions of industry	0	0	0	0	0	0	



		Specific Objectives						
Environmental and/or sustainability objectives of the documents	1.1.	1.2.	2.1.	2.2.	3.1.	3.2.		
Increasing energy capacities based on renewable energy sources	0	0	0	0	0	0		
Increasing the adaptive capacity to extreme weather events in the settlements of the county	+	+	0	0	?	0		
Adaptation measures will be implemented in 30% of agricultural areas of the county by 2050	+	0	0	0	0	0		
There will be no significant deterioration of the county's (wetland) habitats by 2030	+	+	0	0	0	0		
The number of co-operations in the climate protection RDI sector in the county will increase by 10% by 2030	0	0	0	0	0	0		
Supporting the soft tourism in the county	0	0	0	+	0	0		
Increased consideration of climate risk in the county's industrial developments and investments	0	0	0	0	0	0		
Increase in the number of climate-conscious architectural solutions in the county	0	0	0	0	0	0		
Awareness of various energy saving methods for climate mitigation will increase to 40% of the population by 2030	0	+	0	0	0	0		
20% increase in the number of people participating in the awareness raising actions on the effects of climate change	+	+	0	0	0	0		
Raising awareness of climate adaptation opportunities among citizens	+	+	0	0	0	0		
REPUBLIC OF SERBIA								
Industrial Policy Strategy of the Republic of Serbia from 2021 to 2030								
Industry transformation from linear to circular model	+	+	?	0	0	0		
Water management strategy in the territory of the Republic of Serbia until 2	2034							
Water management and sustainable development	+	+	0	?	+	0		
Water use	+	+	0	?	+	0		
Water protection	+	+	0	0	0	0		
Protection against the harmful effects of water	+	+	0	0	+	0		
Nature protection strategy of the Republic of Serbia for the period 2019 to 2019	2025							
Biodiversity protection/conservation	+	+	0	0	0	0		
Improving the system of protected areas and environmental measures	+	+	0	0	0	0		
Sustainable use of natural resources	+	+	0	0	+	0		
Improving public policy and public participation in decision making	0	+	0	+	+	0		
Energy Sector Development Strategy of the Republic of Serbia for the period by 2025 with	orojection	s by 2030						
Transition towards sustainable energy sector	+	0	?	0	0	0		
Sustainable Urban Development Strategy of the Republic of Serbia until 20	30							
Improving conditions for local sustainable economic and urban development	0	0	0	+	0	0		
Improved quality and accessibility of social services, reduced risk of poverty, solved the housing needs of all citizens, achieved social inclusion and demographic renewal of urban areas	0	0	+	0	0	0		
Smart Specialisation Strategy in the Republic of Serbia for the Period from 2020	to 2027							
Education focused on innovations and entrepreneurship	0	0	0	0	0	0		
Tourism Development Strategy of the Republic of Serbia for the Period from 2016 to 2025								



Faving an antal and for a costain ability, abigatives of the decompants		Specific Objectives					
Environmental and/or sustainability objectives of the documents	1.1.	1.2.	2.1.	2.2.	3.1.	3.2.	
Improve and align the methodologies and procedures for the collection and processing of statistical data with international standards and practices	0	0	0	+	?	0	
Strategy for the Development of Culture in the Republic of Serbia from 2020 to	2029						
Improving the regulatory framework, institutional capacity, and system funding in culture	0	0	0	+	+	0	
Development of the system of investments in cultural institutions and protection of cultural heritage	0	0	0	+	0	0	
Development of production, cultural needs and equal participation of citizens in the cultural life	0	0	+	+	0	0	
Improving international cooperation and the process of European integration in the field of culture	0	0	0	+	+	0	
Digitization in culture	0	0	0	+	+	0	

#### Legend

- + Specific objective of Programme is in line with environmental/ sustainability objective
- Specific objective of Programme jeopardizes the achievement of the environmental/ sustainability goal
- ? Specific objective's impact on the environmental objective depends on the way of implementation
- **0** Specific objective of Programme and environmental/ sustainability objective are not related to each other

Figure 4: Relationship between actions of the Programme and objectives of EU-level, national and regional strategies relevant from an environmental point of view

Overall, it can be stated that the actions included in the Programme support the achievement of relatively few environmental and sustainability goals, which is primarily due to the relatively narrow intervention focus of the Programme. Objectives set by most of the actions are mainly focused on various aspects of adaptation to climate change, as well as nature and biodiversity conservation. Finally, it is definitely worth emphasizing that the planned actions are not expected to prevent the achievement of any "green objectives".



## 2.4. Internal consistency of the programme document

The Chapter 1 of the Programme, besides economic and social characteristics, also explores the environmental characteristics of the development area, and identifies the most important environmental conflicts. According to the planning logic, the objectives and actions of the Programme set out in the second chapter are aimed at resolving these.

## 2.4.1. Contradictions between Chapter 1 and Chapter 2 of the programme

Overall, the intervention logic of the Programme adequately reflects the environmental challenges identified in Chapter 1. Most of these, especially vulnerability of natural values and climate change consequences (increasingly extreme weather conditions, water regime, and water balance) are responded in a substantive manner by the relevant actions of the Programme under the specific objectives "Climate change adaptation, risk prevention" and "Biodiversity and reduced pollution". Still, the Programme does not address all the environmental and sustainability challenges identified in the first chapter, which is due to its limited resources and relevantly, the necessity of focusing on the planned developments.

### 2.4.2. Internal consistency of the programme document

The internal synergy of the Programme was examined at the level of each action. The assessment seeked to clarify whether the individual actions together amplify the expected positive or possibly the adverse environmental impacts, further on, whether there are any of them that have conflicting environmental consequences. The results may differ in terms of the effects on different environmental elements. Therefore, for the sake of clarity, in the table below presenting the results of the assessments we have focused on the processes having the greatest impact. Contradictions between the actions of the planned priorities from an environmental point of view

Actions	1.1.1	1.1.2	1.1.3	1.2.1	1.2.2	1.2.3	2.1.1	2.1.2	2.1.3	2.2.1	2.2.2	2.2.3	3.1.1	3.1.2	3.2.1
1.1.1		+	+	+	+	+	0	0	0	0	0	0	+	0	0
1.1.2	+		+	+	+	+	0	0	0	><	0	><	+	0	0
1.1.3	+	+		+	+	+	0	0	0	><	0	><	+	0	0
1.2.1	+	+	+		+	+	0	0	0	><	0	><	+	0	0
1.2.2	+	+	+	+		+	0	0	0	><	0	><	0	0	0
1.2.3	+	+	+	+	+		0	0	0	><	0	><	+	+	0
2.1.1	0	0	0	0	0	0		0	0	0	0	0	0	0	0
2.1.2	0	0	0	0	0	0	0		0	0	0	0	0	0	0
2.1.3	0	0	0	0	0	0	0	0		0	0	0	0	0	0
2.2.1	0	><	><	><	><	><	0	0	0		!	ļ.	0	0	><
2.2.2	0	0	0	0	0	0	0	0	0	ļ.		!	+	+	+
2.2.3	0	><	><	><	><	><	0	0	0	!	!		0	0	><
3.1.1	+	+	+	+	0	+	0	0	0	0	+	0		+	+
3.1.2	0	0	0	0	0	+	0	0	0	0	+	0	+		+
3.2.1	0	0	0	0	0	0	0	0	0	><	+	><	+	+	



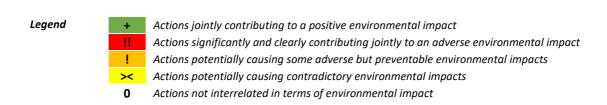


Figure 5: Synergies of actions from an environmental point of view

The main result of the internal environmental consistency analysis of the Programme is that the document does not contain any actions, the simultaneous implementation of which would clearly lead to an increase in environmental conflicts. On the contrary, most actions jointly generate a significant positive environmental impact (e.g. "Awareness raising and educational activities on the effects of climate change" and "Actions aimed at reducing the impact of climate change"). Some of the actions' joint implementation implies a possibly increasing expolitation of and pressure on some environmental elements. Nevertheless, it is not the case that two actions of a completely different nature amplify each other's adverse environmental effects, since they are only different types of developments within the same area of intervention (Culture and Tourism). The Programme also includes some action pairs that may have conflicting environmental effects. Within these few couples, practically, one of the actions belongs to the tourism development, while the other to the "Biodiversity and Pollution Prevention" objective. Also, in this case the key concern is the potential adverse environmental effects of tourism development, which can largely be prevented though, as detailed in Section 4.1. Overall, it can be concluded that the actions of the Programme do not contradict each other in terms of their main environmental impacts.



# 3. CURRENT STATE OF THE ENVIRONMENT IN THE PROGRAMME AREA AND THE LIKELY EVOLUTION THEREOF WITHOUT IMPLEMENTATION OF THE PROGRAMME

This chapter has been completed based on section 2. of the Territorial analysis.

## 3.1. The environmental characteristics of the areas which are likely to be affected by the programme objectives

### 3.1.1. Landscape structure

According to the natural landscape, the programme area is part of the Carpathian Pannonian Region. Almost the entire programme area belongs to the Pannonian Plain macroregion's territory. The Fruška Gora divides the lowlands of the Srem (Posavska ravnica) from the northern part of the programme area. On the southern part of the programme area, the region of Karaška ravan, stuck between the Vršačke planine and the Deliblat is divided as a mesoregion. This is the area where the Karaš and the Nera rivers merge, which is blocked from the wider area of the Pannonian Plain by the Vršac planina.

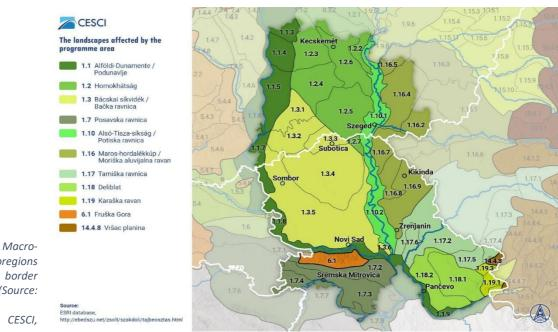


Figure 6: Macroand mesoregions in the border region (Source: Territorial analysis, CESCI, 2020.)

The following is a detailed description of the centre parts of the programme area, including their characteristics affecting landscaping.

**Alföldi-Dunamente/Podunavlje (1.1):** the region includes the former floodplain of the Danube. The marshy and swampy floodplains characteristic of the region has almost completely disappeared due to the regulation and drainage of the Danube. There are larger spots of salines that are disadvantageous to plant production, located on the east side of the region, which are covered by grassland that is valuable from a nature conservation standpoint.



**Homokhátság (1.2):** The Mid-Danube-Tisza Plain lowland is the biggest connected sand area of Hungary, where economic activity is restricted by the limited and irregularly distributed precipitation, as well as the poorly fertile soils. The sand ridge does not have many surface waters.

**Bácskai síkvidék/Bačka ravnica (1.3)** The Banat – and the Subotička peščara – used to be a heath formed by the wind 200 years ago, due to a lack of vegetation. The diverse forms of quicksand on the alluvial fan are covered by a few metres thick typical sandy loess, and excellent, nutrient-rich, calcic chernozem formed on it.

**Posavska ravnica (1.7)**: Along and in the vicinity of the river Sava, which forms the southern border of Vojvodina with Central Serbia and heavily determines the landscape, flora and fauna, large wetland habitats can be found rich in forest resources, birds, reptiles and certain mammals (e.g. deer, boars) in particular.

Alsó-Tisza-síkság/Potiska ravnica (1.10): Mineral waters, thermal springs and oil and natural gas fields in Algyő are the important natural resources of the region. This is the sunniest area of Hungary, which is utilized in heat demanding cultures.

Maros-hordalékkúp/Moriška aluvijalna ravan (1.16): The oil and natural gas fields identified in the area and the thermal wells are significant on a national level in Hungary as well.

**Tamiška ravnica (1.17):** The big rivers of the Carpathian Basin merge in this area, therefore the Banat used to be a swampy area, which has been drained from the 17th century. However, the only desertlike region of Europe is also located here: Deliblat (1.18) sands. Today, most of the heath is covered by grassy pastures and woodlands, as the sand threatening the neighbouring settlements was successfully set with afforestation in the 19th century. There are orchards and vineyards on its southern part.

**The Fruška Gora (6.1)** is a narrow mountain range, which is raised from the Great Pannonian Plain as an island mountain.

To conclude the short introduction of landscapes in the region, we need to emphasize that most of the mesoregions (1.1, 1.3, 1.2, 1.10, 1.16) building the character of the border region are crossing the border, which is splitting the region administratively. This landscape factor can be considered one of the most important cohesion factors of the programme area. However, after reviewing the landscape structure, certain landscape elements should be reviewed as well.

#### 3.1.2. Soil conditions

The programme area is remarkably diverse regarding both its soil types and the physical and water management types of the occurring soils. The chernozem soils and their different versions can be considered as a dominant soil type, and thanks to their crumbly texture, they provide great water and nutrient management for agricultural cultivation. The amount of sandy soils (quicksand, humic sandy soils, chernozem-like sandy soils) is also significant, but their water management conditions are disadvantageous, as they have a strong water absorption ability, but a weak water holding capacity. Regarding geographic scope, it is important to mention meadow soils, which have a mediocre or bad water absorption ability, but a great water holding capacity.



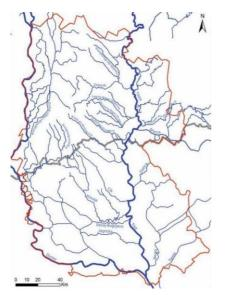
## 3.1.3. Water resources, river basins, water management

The programme area belongs to the water catchment area of the Danube, just like most of the Carpathian Basin. Most of the territory was established by the Danube, the Tisza/Tisa, and their tributaries. Other main rivers of the region are the Mureş, the Körös/Kriš, the Sava, the Temes/Tamiš and the Bega/Begej. Besides the natural water network, the 690 km long Dunav—Tisa—Dunav drainage system, located in Vojvodina AP, is one of the biggest man-made drainage systems in Europe. The water regime of the main rivers is very variable: floods and water scarcity are serious problems. Surface waters maintain significant ecological networks, provide water to agriculture and tourism, provide the replacement of groundwater bodies, and serve as important waterways, especially in the Vojvodina.

Figure 7: The water network of the study area (Source:

http://www.geo.uszeged.hu/wateratrisk/site s/www.geo.u-

szeged.hu.wateratrisk/files/pdf/kotet.pdf)



The quality of the rivers is endangered by both Hungarian and Serbian municipalities. The water quality of the Tisza/Tisa is quite good and the water quality of the Danube has increased as well over the last few years due to the lack of significant industrial installations and as a result of the establishment of municipal sewage treatment plants. The quality of surface waters is also important because drinking water is currently extracted from riverside filter wells in Vojvodina AP, but a clear shift is visible towards artesian wells.

Drinking water supplies are contaminated with arsenic in more than 100 settlements on the Hungarian side of the programme area, and this problem is present on the Serbian territories close to the border as well. The amount of arsenic in produced drinking water in the artesian waters of the region exceeds the European threshold of  $10.0~\mu g/l$ . There is a high amount of methane, iron, manganese, ammonium, and boron components - of a natural origin, just like the arsenic - in some of the water

resources as well, which causes problems.

The water quality status of the Hungarian counties significantly improved with the introduction of the technologies initiated by the Drinking Water Quality Improvement Programme. The quality of drinking water in Vojvodina AP is unsatisfactory, they are using groundwater for water supply.

Only a small number of local governments in the Republic of Serbia have a municipal wastewater treatment plant, with the largest cities (Belgrade, Novi Sad and Niš) discharging untreated wastewater to recipients. Based on the results of an analysis carried out by the Environmental Protection Agency between 1998-2008 using 143 measuring points it can be concluded that the most endangered are rivers and canals in Vojvodina. The situation in Hungary is much more favourable thanks to developments financed from the Operational Programmes. Each of the larger settlements has a wastewater network and the collected wastewater is also being treated. There is a wastewater load on groundwater only in some smaller settlements.



## 3.1.4. Natural values, protected areas, biodiversity

The political borders of the countries in the Carpathian Basin usually cross natural or landscape units, so the landscapes, geological formations, areas and distribution and habitats continue across state border lines.

*Kiskunság Nemzeti Park*: was created in 1975. The park covers an area of 570 km<sup>2</sup> and stretches across the Little Cumania (Kiskunság) region of the Great Hungarian Plain. The size of Natura 2000 territories under conservation management by the Directorate is 180,345 ha. The extension of territories of national importance regarding environmental protection located on the operational area of the Directorate, in addition to the Natura 2000 territories is as follows: Wetlands of international importance: 31,827 ha; MAB biosphere reserves: 108,185 ha; Biogenetic reserve (Kolon-tó): 2,962 ha.

Kórös-Maros Nemzeti Park: The park was created in 1997 for the protection of birds. Körös-Maros National Park has a number of regions such as Kis-Sárrét swamp, Fáspuszta, Mágor-puszta or Kardoskúti Fehértó. It features a bustard reserve established in 1975. The major towns of the area are Szarvas and Dévaványa. The great flocks of birds that can be seen during the autumn migration season at Lake Fehér near Kardoskút. The lake is used as a resting place and nesting site by tens of thousands of plovers, cranes and wild ducks. The reserve at Dévaványa is a refuge for the great bustard, the ostrich of the Hungarian puszta.

**Nacionalni park Fruška Gora:** It has been a national park since 1960, it is characterized by biodiversity, the richness of the vegetation, natural beauty, and rarities. 90% of its area consists of forests, providing a habitat for 1400 plant and 200 bird species. 16 orthodox monasteries raise its cultural value therefore it is also known as the "Serbian Athos".

**Specijalni rezervat prirode Gornje Podunavlje:** it contains territories flooded by the Danube (floodplain forests, swamps, backwaters) and demonstrates a complex water and terrestrial ecosystem.

**Specijalni rezervat prirode Slano Kopovo:** The Slano Kopovo is the best known and the biggest saline lake in the Banat. The saline lake, or rather swamp that seasonally dries out was formed in one of the ancient branches of the Tisza/Tisa, and it has been a significant birds' rest and meeting point for centuries.

**Specijalni rezervat prirode** "Selevenjske pustare": it received the title of Special Protection Area in the 1990s. It is characterised by plain, rich steppes spread in a mosaic way and the diversity of saline, sand, and swamp habitats.

#### 3.1.5. Cultural heritage

#### Built heritage, historical heritage

Among the built heritage elements in Vojvodina, the orthodox churches, and monasteries, built in the baroque period, and the monasteries of Fruška Gora from the late Middle Ages are dominant. There are also several civil buildings there. In addition, a big number of Roman Catholic churches,



monuments (a high number of World War II partisan monuments), archaeological sites and complexes and granaries are located here. There is a limited number of castles, fortresses, ruins, parts of settlements or even entire settlements.

In Hungary, there are 642 monuments, surroundings of monuments and items of monumental value in Bács-Kiskun region, while this number is 644 in Csongrád region.

#### Intellectual cultural heritage elements – national and UNESCO representative lists

The Hungarian intellectual cultural heritage had 40 elements in 2020, of which are four elements have territorial relevance from BácsKiskun and Csongrád-Csanád regions. These are:

- The living tradition of needlepoint in Kiskunhalas
- Living traditions in the cultural area around Kalocsa: embroidery, costumes, folk art ("pingálás") and dancing
- Mat weaving in Tápé
- · The living tradition of making and wearing the traditional shoes of Szeged

There are some other elements covering wider areas, e.g. "Traditional fishing on the lower parts of the Danube in Hungary", "The tradition of the Hungarian blueprint technique", "The tradition of the Hungarian csárdás folk dance", "The living tradition of Hungarian folk string orchestras" and "The tradition of bagpipes in Hungary". Not only their significant locations can be connected to the Hungarian parts of the study area, but, in many cases, they also have a living tradition in Vojvodina.

The number of intangible cultural heritage elements in Serbia is 49. Five of the non-general elements affecting only the areas of Vojvodina can be mentioned:

- Staparsko ćilimarstvo carpet weaving in Stapar
- Naivno slikarstvo Slovaka the naive art of the Slovak national minority in Serbia
- Cipovka znanje i umeće pripremanja tradicionalnog hleba u Vojvodini Bread the method of making traditional bread in Vojvodina
- Bezdanski damast umeće ručnog tkanja ornamentisanog svilenog damasta žakar tehnikom
   Damask weaving in Bezdan the technique of manual damask weaving with patterns, using the Jacquard technique
- Vertep Vertep, the tradition of nativity in Srem



## 3.1.6. Climate characteristics, the impacts of climate change

According to the forecast, years affected by drought will increase on both the Hungarian and the Serbian side. The frequency of droughts increased in the inspected areas over the 50 years between 1962 and 2011. Extreme droughts have become more and more frequent in the second half of the period, besides the increasing trend. Between 1901 and 2016, extremities regarding warm temperature increased and extremities regarding cold temperature decreased because of climate change.

Water scarcity and aridification will not only become more frequent and prolonged, it will also affect the natural environment, natural resources, and agricultural, horticultural and forestry production bases. They also draw attention to the increasing uncertainties of the population's water and food supply and the deteriorating quality of drinking water and food ingredients, while production costs and the risks of corporations and investors increase. Since these risks and challenges are of a regional nature, a close cross-border cooperation is needed to solve the problems.

Extreme weather conditions, posing serious hydrological danger, occur more frequently as a consequence of climate change. The amount of precipitation days decreases, but that of days when a large amount of precipitation falls at once increases. This tendency affects the agricultural sector negatively on both sides of the border, damages soil erosion and flood control systems, and as the soil is unable to absorb intense precipitation, surface run-off can significantly increase. The extremely severe storms and hails are becoming increasingly common environmental phenomena, and they are posing significant risks to agricultural production.

A further consequence of climate change is the increased frequency and severity of floods in the warmer and wetter water period. The risk of floods can also be increased by factors like the mismanagement of floodplains, mud silting up or the incapacity of protection systems. Overall, the annual water balance shows a decreasing trend in the region regarding both surface and groundwater.

## 3.1.7. Natural resources, energy potentials

The following description reviews the most relevant energy sources in the Programme area. The natural conditions of the Programme area are advantageous regarding solar energy utilization, the annual number of hours of sunshine is min. 1900-2200, the average amount of incident solar radiation is 1300 kWh/m². The solar energy production more than tripled (increased by 317%) between 2017 and 2018 in Hungary. However, in Serbia the emphasis of exploitation of electricity production capacities for renewables are not based on solar energy.

The Programme area's rich thermal water capacities are a special feature of the Carpathian Basin's hydrography as a whole. Favourable geological conditions resulted in the outstanding amount of thermal springs. The temperature and amount of thermal water provides an outstanding basis for utilization in several regions. The temperature of extractable thermal water is 90–95°C in Szeged and its surroundings, and 60–80°C in Vojvodina AP and its surroundings. It is worth mentioning, that geothermal energy is only partially renewable, but the Carpathian Basin's huge supply will most probably last for thousands of years.



Biomass as a by-product, serving as a secondary raw material suitable for local thermal energy production, which is largely available as a result of agricultural activities. Biomass is the potential of one of the most significant renewable resources due to the agricultural nature of the Programme area. However, in Serbia a significant part of biomass is burned in the fields instead of being used for energy purposes. In Hungarian counties affected by the Programme, there are more biogas plants and a biomass power plants.

### 3.1.8. Waste management

The amount of municipal waste produced in Bács-Kiskun and Csongrád-Csanád counties was in 2019 296 thousand tons per year, the deposited waste of this is 133 thousand tons per year. 120 thousand tons of waste is recycled. Complying with the EU obligation, the initiatives for the isolated collection, pre-treatment and utilization of bio waste/green waste is necessary for further decreasing the amount of deposited waste, encouraging utilization with cleaner materials and raising awareness and establishing the right behaviour, in order to develop public services. In Serbia, about 80% of domestic waste are collected in an organized manner, the rest goes to the more than 3500 illegal landfills of the country; only 5% of the collected waste is recycled. No progress has been made regarding packaging waste over the last ten years. The recycling ratio in this sector is estimated to be 35–40%1. The underdevelopment of waste management is one of the key problems, the number of illegal landfills is steadily increasing as a result.

## 3.2. Relevant environmental conflicts and problems

Based on the above, the following main environmental conflicts and challenges can be identified in the Programme area:

- The water regime of the main rivers is very variable: floods and water scarcity are serious problems.
- The levels of arsenic in some of the water catchments cause problems. According to the water aquifer geochemical layers, the arsenic is of natural origin. Drinking water supplies are contaminated with arsenic in more than 100 settlements on the Hungarian side of the Programme area, and this problem is present on the Serbian territories close to the border as well. The amount of arsenic in produced drinking water in the artesian waters of the region exceeds the European threshold of 10.0  $\mu$ g/l. There is a high amount of methane, iron, manganese, ammonium, and boron components of a natural origin, just like the arsenic in some of the water resources as well, which causes problems.
- The quality of drinking water in Vojvodina AP is unsatisfactory, they are using groundwater for water supply. These groundwaters contain more arsenic, ammonia, organic matters, borate, sodium, iron, and manganese than allowed.
- A small number of local governments in the Republic of Serbia have a municipal wastewater treatment plant, with the largest cities (Belgrade, Novi Sad and Nis) discharging untreated wastewater to recipients.

<sup>&</sup>lt;u>1</u> Balkan Green Energy News: Waste management in Serbia – problems, challenges, and possible solutions <u>https://balkangreenenergynews.com/waste-management-in-serbia-problems-challenges-and-possiblesolutions/</u>



- Low share of natural areas, unfavourable processes observed on the remaining natural areas (e.g. drying out wetlands). Degradation and transformation of vegetation, spreading of invasive alien species due to the climate change and human activities of the past few decades.
- Aridification (e.g. droughts, forest fires, decreasing groundwater level and deteriorating quality) affecting the cross-border natural environment, natural resources, and agricultural, horticultural and forestry production bases. Growing production costs and risks to economic activities heavily relying on climate conditions turning increasingly unfavourable because of above average vulnerability to climate change.
- Increasing frequency and intensity of hydrological (e.g. flooding, inland water) and extreme meteorological phenomena (e.g. sudden downpours, storms, hails). Need for better harmonised water management and water protection.

## 3.3. Likely evolution of the environment without implementation of the Programme

The lack of implementation of the Programme might cause effects of different orientation on the state of the environmental elements and systems.

The lack of implementing the actions explicitly addressing environmental challenges (under specific objectives "Climate change adaptation, risk prevention" and "Biodiversity and reduced pollution") may result in the persistence or possible escalation of existing environmental conflicts. Due to the fact that the Programme's environment-focused actions contribute the most to the preservation of natural and semi-natural habitats, and biodiversity, as well as to the adaptation to the more and more extreme climatic conditions, the lack of planned developments would primarily have an adverse effect on the vulnerability of sectors particularly exposed to climate change (such as water management, agriculture, forestry).

Contrary to the above, the absence of actions with an environmental risk, limited to tourism development within the Programme, would logically avoid environmental pressures arising from this activity. However, due to the extremely low level of associated environmental risks (see Chapter 4.1 for details), the planned development of tourism is unlikely to have a significant impact on the state of the environment, i.e. the absence of these elements of the Programme would not result in significant environmental benefits.



## 4. LIKELY ENVIRONMENTAL EFFECTS OF PROGRAMME IMPLEMENTATION

## 4.1. Potential impacts on environmental systems

#### 4.1.1. Soil

No programme actions were identified as potentially leading to a permanent and significant burden on soils. Only some tourism developments might cause slight negative impacts, but only on a point-by-point basis, possibly at municipal level. The potential adverse effects are expected to be significantly offset by those actions which include elements resulting targeted improvement of soil conditions, such as elimination of pollution, and measures related to agricultural activities.

### A) Actions with no impact on soil

- 1.1.1. Joint development, coordination and improvement of the cross-border risk prevention and disaster management systems
- Actions under specific objective "2.1. Education and lifelong learning"
- 2.2.2. Cultural cooperation
- 2.2.3. Joint management of information for tourism and cultural purposes
- Actions under specific objective "3.1. Harmonious neighbourly relations through cooperation"
- Actions under specific objective "3.2. Border crossing management"

## B) Actions with likely positive effect on soil conditions

Specific objective / Action	Like	ely positive impact on e	nvironmental system	
	Likelihood of the impact	Duration and frequency of the impact	Reversibility of the impact	Geographical scope of the impact
1.1.2. Joint actions aimed to reduce	high	lasting	reversible	regional
the impact of climate change, addressing natural phenomena occurring as a consequence of climate change	and qualitative condit and on the other hand will improve and ever physical condition of s adaptation intervention improvement in the con- Recommended measure	ion of soils. Intervention, water abundant period nout the water balance soils and reduces the ricons in the agricultural andition of arable land.	positive effect on both ons addressing droughts discharacterized with inlace of soils, which direct sk of wind erosion. Addial sector might specifications	, water scarcity, and excess water ly improves the tionally, climate ally lead to an
		•	ojects, occasional or peri ded in order to protect a	0



Specific objective / Action	Like	Likely positive impact on environmental system								
	prepared by a the economic	a comparative assessme value gain or other pu	and for water manager ent of the local economi blic benefit gain in the e here is a clear overall val	c value loss and nvironment and						
1.1.3. Joint awareness raising	Likelihood of the impact	Duration and frequency of the impact	Reversibility of the impact	Geographical scope of the impact						
and educational	medium	lasting	reversible	regional						
activities on causes and consequences of climate change	of the target groups of e.g. precision farming	the Action) related to	stly via awareness raising climate change and adap ng technologies, natura	tation (resulting						
1.2.1. Joint activities which	Likelihood of the impact	Duration and frequency of the impact	Reversibility of the impact	Geographical scope of the impact						
identify and	high	lasting	reversible	regional						
contribute to the elimination of the cross-border pollution sources	eliminating pollution,	•	action might lead to fase re on soils and the indirection ficantly reduced.							
1.2.2. Joint	Likelihood of the impact	Duration and frequency of the impact	Reversibility of the impact	Geographical scope of the impact						
initiatives for ensuring the	medium	lasting	reversible	regional						
sustainable development of natural areas	biodiversity, protecti	ing and revitalizing I habitats, thus the orga soils can get relieved fr	rect soil protection imposed complex ecosystems anic matter supply of the comburdensome effects.	promotes the soils in the area						
1.2.3. Joint awareness raising and educational	Likelihood of the impact	Duration and frequency of the impact	Reversibility of the impact	Geographical scope of the impact						
activities on	low	lasting	reversible	regional						
environmental and nature protection topics in the border region	raising on the adverse	e effects of human cons e soil exploitation gets i	able use of natural resous umption) may have a preduced as a result of dis	ositive effect on						



#### C) Actions with adverse effect on soil

None of the actions.

### D) Actions potentially also causing adverse effect on soil

Specific objective / Action	Potential negative impact on environmental system								
	Likelihood of the impact	Duration and frequency of the impact	Reversibility of the impact	Geographical scope of the impact					
2.2.1.	low	periodic, annual	reversible	municipal					
Development of joint tourism products with joint marketing management of these products	tourism development, rather sensitive soils (I scope of loads is highly few point-like or smalle Recommended measur	can typically generate meadow soils, alluvial dependent on the nur er areas may be affecte es: ssures on soils can be	such as active/ ecoto more traffic in areas c soils, etc.). The extent mber of visitors, but it is ed.	haracterized with and geographical s likely that only a					

#### 4.1.2. Air

No Actions of the Programme were identified as potentially leading to a permanent and significant increase in air pollutant emissions. Although tourism developments imply a possible moderate emission increase, mainly from transport, they are not expected to have a significant impact on air pollution in the area due to the nature and volume of the planned developments. It is definitely worth mentioning that the Programme devotes dedicated resources, among other environmental elements, to the reduction of air emmissions.

## A) Actions not affecting air quality

- Actions under specific objective "1.1. Climate change adaptation, risk prevention"
- Actions under specific objective "2.1. Education and lifelong learning"
- 2.2.2. Cultural cooperation
- Actions under specific objective "3.1. Harmonious neighbourly relations through cooperation"



## B) Actions with a likely positive impact on air quality

Specific objective / Action	Likely positive impact on environmental system				
	Likelihood of the impact	Duration and frequency of the impact	Reversibility of the impact	Geographical scope of the impact	
1.2. Biodiversity	high	lasting	reversible	municipal	
and reduced pollution	Some of the actions under the specific objective "Biodiversity and reduced pollution", among targeting other environmental elements, explicitly aim to reduce air pollutant emissions in particular by identifying sources of pollution, supporting pilot projects for pollution prevention, and environmental awereness raising through encouraging collaborations of this profile. All this, albeit with different efficiencies, obviously helps to mitigate air pollution problems in the development area.				
3.1.1. Building up	Likelihood of the impact	Duration and frequency of the impact	Reversibility of the impact	Geographical scope of the impact	
mutual trust, in	low	lasting	reversible	regional	
particular by encouraging 'people to people' (P2P) actions	management practice management compar improvement of munic	all, experience exchangernments and municipal eholders can indirectly king good practices and e, the magnitude of the	alities, municpal result in the developing joint		
3.2.1. Capacity	Likelihood of the impact	Duration and frequency of the impact	Reversibility of the impact	Geographical scope of the impact	
development of	low	lasting	reversible	regional	
border crossing management and mobility	Most of the planned actions do not have an impact on air quality, as they are mainly aimed at improving the equipment and human resources of border crossing points. However, one of their aims is to reduce temporary congestion at borders, which, in addition to reducing waiting times, also contributes to reducing temporary local emissions of air pollutants from transport.				

## C) Actions with adverse effect on air quality

None of the actions.



### D) Actions potentially also causing adverse effect on air quality

Specific objective / Action	Potential negative impact on environmental system				
2.2.1.	Likelihood of the impact	Duration and frequency of the impact	Reversibility of the impact	Geographical scope of the impact	
	low	periodic, annual	revirsible	point-like	
Development of joint tourism products with joint marketing management of these products;  2.2.3. Joint management of information for tourism and cultural purposes	together here within the due to the growing tremissions. At the same directions of the Program cultural tourism of regions sub-sectors. Consequent posing high risk in term.  Recommended measur.  When developing implement end to give prefer.	ne environmental reportant and an	two tourism-related acort. Enhancement of tourism-related acort. Enhancement of tourism lead to an increase emphasized that the lowest emissions out the lowest emissions out the Programme can not leave the gramme can not leave the gramme can not leave the use of the modes of transport (e.gram between attractions).	rism, in particular e in air pollutant key development ourism, as well as at of of all tourism to be considered as the c	

#### 4.1.3. Noise and vibration

The actions defined in the Programme basically do not affect the noise or vibration pollution of the area. Accordingly, none of them contributes to a sustained increase in local noise and vibration exposure in excess of the relevant health limit values, on the other hand, it does not contribute to the reduction of such local impacts either. Among the supported activities, the potential for noise pollution may arise only in the case of outdoor cultural events with a larger number of visitors (limited to the period of the given event and to the surrounding settlements), which, however, can be effectively reduced or even eliminated by appropriate preventive measures.

### A) Actions not having an effect related to noise and vibration exposure

- Actions under specific objective "1.1. Climate change adaptation, risk prevention"
- Actions under specific objective "1.2. Biodiversity and reduced pollution"
- Actions under specific objective "2.1. Education and lifelong learning"
- 2.2.1. Development of joint tourism products with joint marketing management of these products
- 2.2.3. Joint management of information for tourism and cultural purposes



- Actions under specific objective "3.1. Harmonious neighbourly relations through cooperation"
- Actions under specific objective "3.2. Border crossing management"
- B) Actions with a likely positive impact related to to noise and vibration exposure

None of the actions.

C) Actions with adverse effect related to to noise and vibration exposure

None of the actions.

#### D) Actions potentially also causing adverse effect related to noise and vibration exposure

Specific objective / Action	Potential negative impact on environmental system				
	Likelihood of the impact	Duration and frequency of the impact	Reversibility of the impact	Geographical scope of the impact	
	low	one-off	reversible	point-like	
2.2.2. Cultural cooperation	Among the cultural programmes, events and festivals, there is a possibility of point-li periodic noise pollution in the case of outdoor ones, the extent of which depends the volume and circumstances of the event, however, significant noise exposure affected communities can be avoided by preventive measures, also taking into account frequency.				
	Recommended measur	es:			
	efforts should locations fart	be made not to sched	ordance with noise prouded to the louder events for the areas, and to previous	e night, to choose	

## 4.1.4. Surface waters and groundwater

By their nature, a major proportion of the Programme's actions do not make any impact on surface water or groundwater. On the other hand, there are specific water management actions/interventions included in the document as well, which are all about to improve the status of surface water and groundwater. Slight negative effects can be predicted only in the case of water tourism actions, with negligible and manageable extent though.

- A) Actions not having an effect on surface water and groundwater
- Actions under specific objective "2.1. Education and lifelong learning"
- 2.2.2. Cultural cooperation
- 2.2.3. Joint management of information for tourism and cultural purposes



- Actions under specific objective "3.1. Harmonious neighbourly relations through cooperation"
- Actions under specific objective "3.2. Border crossing management"

## B) Actions with a likely positive impact on surface water and groundwater

Specific objective / Action	Likely positive impact on environmental system				
1.1.2. Joint actions aimed to reduce	Likelihood of the impact	Duration and frequency of the impact	Reversibility of the impact	Geographical scope of the impact	
the impact of	high	lasting	reversible	regional	
climate change, addressing natural phenomena occurring as a consequence of climate change	The focal point of the action is to improve water management and reduce water related sensitivity of the area. Therefore, the overall quantitative and qualitative status of surface water and groundwater is expected to improve once the intervention gets implemented. By protecting the natural habitats, the status of the area's wetlands can also be improved, which leads to an enhancement of the status of waters, too.				
	Likelihood of the impact	Duration and frequency of the impact	Reversibility of the impact	Geographical scope of the impact	
1.1.3. Joint awareness raising	medium	lasting	reversible	regional	
and educational activities on causes and consequences of climate change	population and agricengagement of both to quantity of surface was technologies and dro	cultural enterprises. Varget groups is planne vaters and groundwate ught-tolerant species.	of water conservation, by the framework of the framework	of the action, , protecting the ng water-saving pportunities for	
	Likelihood of the impact	Duration and frequency of the	Reversibility of the		
	impace		impact	Geographical scope of the impact	
1.2.1. Joint activities which	high	<b>impact</b> lasting	<b>impact</b> reversible		
1.2.1. Joint activities which identify and	high	<b>impact</b> lasting	reversible	scope of the impact regional	
activities which	high The action can clearly	impact lasting y improve the quality		scope of the impact regional groundwater by	
activities which identify and contribute to the elimination of the	high  The action can clearly eliminating pollution. amount of microplastic	impact lasting y improve the quality Particular attention has	reversible of surface waters and a	scope of the impact regional groundwater by of reducing the	
activities which identify and contribute to the elimination of the cross-border	high  The action can clearly eliminating pollution. amount of microplastic water.	lasting y improve the quality Particular attention has cs, which are currently o	reversible of surface waters and a to be drawn to the goal	scope of the impact regional groundwater by of reducing the	
activities which identify and contribute to the elimination of the	high  The action can clearly eliminating pollution. amount of microplastic water.  Recommended measu  In addition to appropriate to	impact  lasting  y improve the quality  Particular attention has  cs, which are currently cores:  to the reduction of mico carry out pollutant ass	reversible of surface waters and a to be drawn to the goal	regional groundwater by of reducing the attic pollutants in atters, it is also ng water supply.	
activities which identify and contribute to the elimination of the cross-border	high  The action can clearly eliminating pollution. amount of microplastic water.  Recommended measu  In addition to appropriate to	impact  lasting  y improve the quality  Particular attention has  cs, which are currently cores:  to the reduction of mico carry out pollutant ass	reversible  of surface waters and a  to be drawn to the goal one of the most problema  croplastics in natural w essment in case of drinki	regional groundwater by of reducing the attic pollutants in atters, it is also ng water supply.	



Specific objective / Action	Likely positive impact on environmental system				
development of natural areas	By improving the status and revitalization of natural habitats, the status of natural waters also gets better. Significant parts of natural habitats are wetlands, thus revitalization also enhances water balance of the area. Natural plant associations also				
1.2.3. Joint awareness raising and educational	play a significant role in the filtration and purification of surface water.  Recommended measures:  Priority has to be given for revitalization and establishment of habitats and plant associations (coastal strips, wetlands, shelter belts, etc.) related to surface waters and agricultural areas should be given priority. Development of these habitats also serves the purposes of other interventions.  Likelihood of the impact  Reversibility of the impact				
activities on	law	lasting	reversible	regional	
environmental and nature protection topics in the border region	Some elements of the action (such as sustainable use of natural resources, awareness raising on the adverse effects of human consumption) may have a positive effect on the status of natural waters, if dissemination and awareness raising activities will contribute to reducing water consumption.				

## C) Actions with adverse effect on surface waters and groundwater

None of the actions.

## D) Actions potentially also causing adverse effect on surface waters and groundwater

Specific objective / Action	Potential negative impact on environmental system				
2.2.1.	Likelihood of the impact	Duration and frequency of the impact	Reversibility of the impact	Geographical scope of the impact	
Development of	low	periodic, annual	reversible	municipal	
joint tourism	Water tourism is one of the development directions the action focuses on. In terms of				
products with joint	the potentially affecte	d water bodies, grow	ving number of visitors	may lead to an	
marketing	increased pressure on waters, even if assumed that environmental consciousness of				
management of	water tourism participants is higher than average. The extent and geographical scope				
these products	of impacts is highly dependent on the number of visitors, but is most likely to occur				
	near the coastal water tourism infrastructure elements (boat ports and marinas, coastal				
	accommodations, tour	st facilities, nature tra	ils, etc.).		



## 4.1.5. Biodiversity, flora, fauna, habitats, Natura 2000 territories, nature reserves

The Programme does not support major infrastructural developments; periodic pressure on habitats is likely to be caused only by some types of tourism actions. No significant negative impact is expected. At the same time, indirect and direct positive effects can be expected as a result of several interventions. The Programme also includes specific habitat protection and revitalization measures generating positive impacts with a high probability and on a lasting basis. Spill-overs of water management, agriculture, climate change adaptation and pollution reduction related interventions may improve the status of habitats and protected areas, as well as increase the biodiversity of the area concerned.

In terms of meeting the requirements of Article 6(3) of Council Directive 92/43/EEC of 21 May 1992 on the conservation of natural habitats and of wild fauna and flora, our findings presented in the following sub-chapters indicate that the measures included in the Programme are not expected to have a significant impact on the conservation status of the species and habitat types on which the Natura 2000 sites are based. However, the level of detail of the Programme does not allow for more specific statements and recommendations than those set out below. This is because the Programme, by its nature, does not contain precise information on the expected locations and details of the developments. However, in the case of investments in specific Natura 2000 sites, the final beneficiaries are required to carry out a detailed Natura 2000 impact assessment, which will allow the identification and prevention of potential risks.

- A) Actions not having an effect on biodiversity, flora, fauna, and Natura 2000 territories, nature reserves
- 1.1.1. Joint development, coordination and improvement of the cross-border risk prevention and disaster management systems
- Actions under specific objective "2.1. Education and lifelong learning"
- 2.2.2. Cultural cooperation
- 2.2.3. Joint management of information for tourism and cultural purposes
- Actions under specific objective "3.1 Harmonious neighbourly relations through cooperation"
- Actions under specific objective "3.2. Border crossing management"
- B) Actions with a likely positive impact on biodiversity, flora, fauna, and Natura 2000 territories, nature reserves

Specific objective / Action	Likely positive impact on environmental system				
1.1.2. Joint actions aimed to reduce the impact of	Likelihood of the impact	Duration and frequency of the impact	Reversibility of the impact	Geographical scope of the impact	
climate change,	high	lasting	reversible	regional	



Specific objective / Action	Like	ely positive impact on e	environmental system			
addressing natural phenomena occurring as a consequence of climate change	Being a multipurpose intervention, all of its elements may have a positive impact on wildlife and protected natural areas. Indirect effects may be generated by water management developments and measures aimed at reducing climate change exposure of agriculture. Considering biodiversity, measures targeting the protection of natural habitats may play a key role, which can clearly have a positive effect on both flora and fauna, and the condition of Natura 2000 sites. Though the action aims at reducing the impact of climate change, on the top of the spill-over effects, the planned measures themselves have a potential for improving the ecological condition of habitats, too.					
1.1.3. Joint	Likelihood of the impact	Duration and frequency of the impact	Reversibility of the impact	Geographical scope of the impact		
awareness raising and educational	low	lasting	reversible	regional		
activities on causes and consequences of climate change	Both the action by its nature, and its target groups (community members and farmers) can only have a limited direct impact on biodiversity. At the same time, potential beneficiaries can also include nature conservation organizations, which can entail implementing actions with direct positive effects on biodiversity and ecological status of protected areas.					
1.2.1. Joint	Likelihood of the impact	Duration and frequency of the impact	Reversibility of the impact	Geographical scope of the impact		
activities which	medium	lasting	reversible	regional		
identify and contribute to the elimination of the cross-border pollution sources	The intervention is of importance for wildlife, as the goal is to reduce polle soil and water, thus pressure on all habitats can be reduced. However, it is we that one-off interventions alone are not sufficient to achieve lasting effects.					
	Likelihood of the impact	Duration and frequency of the impact	Reversibility of the impact	Geographical scope of the impact		
	high	lasting	reversible	regional		
1.2.2. Joint initiatives for ensuring the sustainable development of natural areas	In terms of habitats, this is the most important action of the whole programme, as the action just aims to improve the status of natural habitats. The revitalization and restoration of natural habitats has to be highlighted. It is forward-looking that the programme also emphasizes the issue of natural areas affected by ecotourism and active tourism, which ensures that possible negative effects of tourism are also addressed within the programme itself. There is no doubt that the development of active and ecotourism, including the creation of nature trails, entails risks for the protection of biodiversity. However, their management can be more effective if they are carried out as part of nature conservation projects by organisations involved in nature conservation.					



Specific objective / Action	Likely positive impact on environmental system				
1.2.3. Joint awareness raising	Likelihood of the impact	Duration and frequency of the impact	Reversibility of the impact	Geographical scope of the impact	
and educational	medium	lasting	reversible	regional	
activities on environmental and nature protection topics in the border region	environmental awarer awareness raising and habitats and biodiver beneficiaries also inclu	ness) may have indirect d education activities rsity are also planned	stainable use of resou beneficial effect on wild specifically related to specifically related to the Besides, the fact than sible for the maintenary wildlife.	llife. In addition, wildlife, natural at the potential	

C) Actions with adverse effect on biodiversity, flora, fauna, and Natura 2000 territories, nature reserves

None of the actions.

D) Actions potentially also causing adverse effect on biodiversity, flora, fauna, and Natura 2000 territories, nature reserves

Specific objective / Action	Potential negative impact on environmental system					
	Likelihood of the impact	Duration and frequency of the impact	Reversibility of the impact	Geographical scope of the impact		
	low	periodic, annual	reversible	municipal		
	Water tourism is one o	f the development dire	ections the action focus	es on. In terms of		
2.2.1.	the potentially affected water bodies, growing number of visitors may lead to an					
<b>Development of</b>	increased pressure on waters, even if assumed that environmental consciousness of					
joint tourism	water tourism participants is higher than average. The extent and geographical scope					
products with joint	of impacts is highly dependent on the number of visitors, but is most likely to occur					
marketing	near the coastal water t	ourism infrastructure	elements (boat ports an	d marinas, coastal		
management of	accommodations, tourist facilities, nature trails, etc.). We also draw attention to the					
these products	possibility of light pollution, as illuminated waterfront plazas, street lights, etc. can have					
	a disturbing effect on w	vildlife. However, no p	ermanent and significar	it increase in light		
	pollution is expected fo	or the HUSRB Programi	me.			
	Recommended measures:					
	•	of coastal infrastructu tected or sensitive nat	ral elements of water t tural areas.	ourism should be		



#### 4.1.6. Climate

With regard to climate, the expected effects of the planned Programme Actions is worth to be examined from two perspectives: once, their consequences on greenhouse gas emissions, second, their role in facilitating adaptation to the increasingly extreme climatic conditions.

Overall, no actions within the Programme have been identified that would result in a lasting and definite pressure on or change the components of the climate system, or would hinder the efficient adaptation. On the contrary, at most of the planned developments, positive expected effects tend to dominate from a climate perspective. Nevertheless, some very low environmental risks can be identified in case of the tourism and bordercrossing actions, which can however be effectively prevented by appropriate measures.

- A) Actions not having an effect on climate as an environmental system
- Actions under specific objective " 2.1. Education and lifelong learning"
- 2.2.2. Cultural cooperation
- B) Actions with a likely positive impact on climate as an environmental system

Specific objective / Action	Likely positive impact on environmental system						
1.1.1. Joint development, coordination and	Likelihood of the impact	Duration and frequency of the impact	Reversibility of the impact	Geographical scope of the impact			
improvement of the cross-border risk prevention and disaster management systems	medium periodic, annual reversible point-like  The action may play a significant role first of all in climate change adaptation, as t shift in climate parameters induce an increased frequency of extreme weather ever (e.g. storms, torrential rains). The joint development of disaster management institutional systems through enhancing response capacity, and preparing the population for these critical weather situations, which are expected to recur in a few years time, will help to protect human life and property more effectively.						
1.1.2. Joint actions aimed to reduce the impact of	Likelihood of the impact	Duration and frequency of the impact	Reversibility of the impact	Geographical scope of the impact			
climate change,	high	lasting	reversible	regional			



Specific objective / Action	Like	ely positive impact on e	nvironmental system				
addressing natural phenomena occurring as a consequence of climate change	In line with its title, the action will be effective in helping climate change adaptation, especially in the most vulnerable development areas: water management, agriculture and nature conservation. Out of the possible measures, only water retention is specifically mentioned by the Programme, which is definitely welcome, but this way the potential effectiveness of the other action areas cannot be thoroughly assessed at the given level of planning and specification of the Programme.  Recommended measures:  It is recommended that during Programme implementation a priority should be given to those solutions that, in addition to climate change adaptation contribution, also result in the mitigation of greenhouse gas emissions (e.g. agricultural practices that increase the organic matter content of soils).						
1.1.3. Joint	Likelihood of the impact  Duration and frequency of the impact  Geograph scope of to impact						
awareness raising and educational activities on causes and consequences of climate change	medium lasting reversible regional  The action essentially aims to raise awareness and train two target groups, farmers and community members, in relation to climate change and adaptation to it. We strongly support addressing both target groups; thanks to an effective communication, significant results might be achieved in the adaptation field, even more likely among farmers, who also have a direct financial interest. However, as generally at awareness raising activities, indirect positive effects can be expected, so no certain extent of impacts can be determined.						
1.2.1. Joint activities which	Likelihood of the impact	Duration and frequency of the impact	Reversibility of the impact	Geographical scope of the impact			
identify and contribute to the elimination of the cross-border pollution sources	low lasting reversible regional  The action has no direct impact on climate protection or adaptation. At the same time, exploring pollution sources and removing pollutants from the atmosphere, water bodies and soil may indirectly help to prevent pollution and reduce the volume of harmful activities resulting pollution, which, at the ame time, may lead to a reduction in greenhouse gas emissions.						
	Likelihood of the impact	Duration and frequency of the impact	Reversibility of the impact	Geographical scope of the impact			
1.2.2. Joint initiatives for ensuring the sustainable development of natural areas	high lasting reversible regional  The action may have a direct impact on climate protection or adaptation, although this linkage is not mentioned in the Programme itself. Increasing biodiversity, protecting and revitalizing complex ecosystems will make natural and semi-natural areas more resilient towards the increasingly extreme climatic conditions. Preserving and expanding green spaces will also play an important role in climate protection by increasing carbon sequestration capacity.						



Specific objective / Action	Like	ely positive impact on e	nvironmental system				
Action	Recommended measu	res:					
	<ul> <li>Besides focusing on native species in the Programme implementation, it is als advised to support the protection and introduction of those which are able to adapt to climatic conditions expected in the future, can potentially reach the target areas by natural dispersal, but are not able to spread in the cultivate area due to human constraints. Only the planting of species which have beed identified by scientific risk analysis as unsuitable for aggressive invasive spread can be supported.</li> </ul>						
1.2.3. Joint awareness raising and educational	Likelihood of the impact	Duration and frequency of the impact		Geographical scope of the impact			
activities on	low	lasting	reversible	regional			
environmental and nature protection topics in the border region	Although the action does not specify climate protection, environmental education may also have an (indirect) positive effect on climate protection, therefore it is definitely encouraged.						
3.1.1. Building up	Likelihood of the impact	Duration and frequency of the impact	Reversibility of the impact	Geographical scope of the impact			
mutual trust, in particular by	medium	lasting	reversible	regional			
encouraging 'people to people' (P2P) actions	Among many elements of the action, above all, experience exchange on green urban management practices across local governments and municipalities, municipal management companies and other stakeholders can indirectly result in reducing greenhouse gas emissions and successful municipal adaptation. However, due to its indirect nature, the magnitude of the effect cannot be determined.						
	Likelihood of the impact	Duration and frequency of the impact	Reversibility of the impact	Geographical scope of the impact			
3.1.2. Actions supporting better	medium	lasting	reversible	regional			
cooperation governance	medium lasting reversible regional  A common feature of the numerous activities involved is that they aim to strengthen cross-border socio-economic cooperation. This can be considered beneficial from the climate protection aspect, as the emergence of shorter supply chains and regional integrated labour markets will result overall in the reduction of transport and public transport needs and thus of greenhouse gas emissions.						

#### C) Actions with adverse effect on climate as an environmental system

None of the actions.



#### D) Actions potentially also causing adverse effect on climate as an environmental system

Specific objective / Action	Potential negative impact on environmental system								
	Likelihood of the impact	impact impact impact scc							
	low	periodic, annual	reversible	point-like					
2.2.1.	As having same impact	on the climate syster	m, these two tourism-re	elated actions are					
Development of	treated together here	within the environme	ntal report. Enhanceme	ent of tourism, in					
joint tourism	particular due to the	growing transportation	on needs, operation of	accommodation					
products with joint	establishments and attractions, entail significant greenhouse gas emission, however,								
marketing	its level can be reduced by various means. At the same time, it should be emphasized								
management of	that the key development directions of the Programme, above all development of								
these products	active and ecotourism,	active and ecotourism, imply the lowest emissions out of of all tourism sub-sectors.							
2.2.3. Joint management of information for tourism and	Furthermore, as these tourism types might replace long-distance travelling, perhaps even air travel, it is assumed (however, not justified) that they can even be beneficial from a climate protection point of view. Consequently, tourism actions of the Programme can not be considered as posing high risk in terms of climate protection.								
cultural purposes	Recommended measur	res:							
	implement en to give prefer	ergy efficiency aspects, ence to low-emission	, to increase the use of romodes of transport (e.g	<ul> <li>When developing tourism infrastructure, efforts should be made to fully implement energy efficiency aspects, to increase the use of renewable energy, to give preference to low-emission modes of transport (e.g. enabling public transport access, to encourage cycling between attractions).</li> </ul>					

#### E) The nature of effects on climate cannot be determined at the planning level of the Programme

Specific objective / Action	Environmental impact cannot be determined on the basis of the plan							
	Likelihood of the impact	Duration and frequency of the impact	Reversibility of the impact	Geographical scope of the impact				
	low	lasting	reversible	regional				
3.2.1. Capacity development of border crossing management and mobility	extended, the i	o count with a possible Although this may incre o far. From climate pro decisive, but its extent pads' traffic conditions.	e capacity developme ase traffic locally, it not tection point of view, can only be assessed be established or ar be made on the based d sections concerned	ent of the existing may also eliminate the total volume of after a thorough the existing one be sis of current and the in order to avoid				



## 4.1.7. Built environment, landscape, settlement surroundings, and cultural heritage

Overall, no actions within the Programme have been identified that would endanger the built and urban environment, cultural heritage, and landscape values. On the contrary, implementation of majority of the planned developments is expected to have a positive effect on the state of the systems and values in question.

## A) Actions not having an effect on the built environment, landscape, settlement surroundings, and cultural heritage:

- 1.2.1. Joint activities which identify and contribute to the elimination of the cross-border pollution sources
- 1.2.2. Joint initiatives for ensuring the sustainable development of natural areas
- Actions under specific objective "2.1. Education and lifelong learning"
- Actions supporting specific objective "3.1. Harmonious neighbourly relations through cooperation"
- 3.2.1. Capacity development of border crossing management and mobility
- B) Actions with a likely positive impact on the built environment, landscape, settlement surroundings, and cultural heritage

stems and the targ	•	Reversibility of the impact reversible ent of disaster manageme population is the constant above all buildings and	servation of the		
ne of the explicit goa stems and the targ	Is of the joint developmented preparation of the	ent of disaster managem e population is the cons	ent institutional servation of the		
stems and the targ	eted preparation of the	e population is the cons	servation of the		
_					
	the built environment	above all buildings and	d constructions		
chnical condition of		, above an bananigs and	a constructions.		
Developments also supported by the Programme whith a risk prevention aim play a					
rticularly important	role.				
Likelihood of the impact	Duration and frequency of the impact	Reversibility of the impact	Geographical scope of the impact		
high	lasting	reversible	regional		
high lasting reversible regional  The planned actions focus on facilitating the adaptation of sectors being particular vulnerable to climate change, such as water management, agriculture and natu conservation. Among the environmental elements and systems assessed in the chapter, the individual actions serve in the first place the preservation of the landscap structure and landscape values, primarily by promoting the preservation of the nature					



Specific objective / Action	Like	ely positive impact on e	nvironmental system						
	endowments which determine the landscape features, and partly the connected forms of farming under a changing climate.  Recommended measures:  It is important that climate adaptation related developments within all affected sectors should fit to the traditional landscape conditions, and strive for their preservation and possible revitalization (e.g. maintenance and establishment of agroforestry systems in agricultural adaptation).								
1.1.3. Joint awareness raising and educational	Likelihood of the impact	frequency of the scope of							
activities on causes	low	lasting	reversible	regional					
and consequences of climate change	climate change related	d one essentially aims t	iming at awareness raising to raise awareness and	train two target					
1.2.3. Joint awareness raising and educational activities on environmental and nature protection topics in the border region	groups, farmers and community members, in relation to climate change and adaptation to it. While awareness raising of the former target group can primarily contribute to landscape preservation (see the description at the previous action), the knowledge transfer targeting the population may add to the protection of the built environment and its preservation among more extreme climatic conditions. Environmental awareness raising may have a similar effect. However, the beneficial effects are indirect, so their magnitude is uncertain.								
	Likelihood of the impact	Duration and frequency of the impact	Reversibility of the impact	Geographical scope of the impact					
2.2.2. Cultural	medium	lasting	reversible	regional					
cooperation	Although the Program		cal cultural heritage cor	_					
			Although the Programme does not define local cultural heritage conservation as an						
	explicit goal of the supported cultural cooperations, it is obvious that in the framew of such regional cooperations and events there are wide opportunities to nurt strengthen and present the local cultural intangible heritage.								
	of such regional coop	erations and events th	ere are wide opportuni	the framework					
2.2.1.  Development of	of such regional coop	erations and events th	ere are wide opportuni	the framework					
Development of joint tourism	of such regional coop strengthen and presen  Likelihood of the impact  medium	Duration and frequency of the impact	nere are wide opportuning properties.  Reversibility of the impact reversible	Geographical scope of the impact regional					
Development of joint tourism products with joint	of such regional coop strengthen and presen  Likelihood of the impact  medium  The two tourism-relat	Duration and frequency of the impact lasting ed actions have a joint	Reversibility of the impact reversible	Geographical scope of the impact regional mental elements					
Development of joint tourism	of such regional coop strengthen and present Likelihood of the impact medium  The two tourism-relat and systems concerned.	Duration and frequency of the impact lasting ed actions have a joint ed, as both have the sar	Reversibility of the impact reversible impact on the environme ultimate goal: to book	Geographical scope of the impact regional mental elements ost (most of all)					
Development of joint tourism products with joint marketing	of such regional coop strengthen and present Likelihood of the impact medium  The two tourism-relat and systems concerned active and eco-tourism	Duration and frequency of the impact lasting ed actions have a joint ed, as both have the same as well as cultural too.	Reversibility of the impact reversible impact on the environme ultimate goal: to bourism in the region. All	Geographical scope of the impact regional nental elements ost (most of all) this provides an					
Development of joint tourism products with joint marketing management of these products	of such regional coop strengthen and present Likelihood of the impact medium  The two tourism-relat and systems concerne active and eco-tourism opportunity for a target	Duration and frequency of the impact lasting ed actions have a joint ed, as both have the same as well as cultural to eted protection and present at the lasting and present ed, as well as cultural to eted protection and present ed.	Reversibility of the impact reversible impact on the environme ultimate goal: to bourism in the region. All sentation of the local into	Geographical scope of the impact regional nental elements ost (most of all) this provides an angible and built					
Development of joint tourism products with joint marketing management of these products  2.2.3. Joint	of such regional coop strengthen and present Likelihood of the impact medium  The two tourism-relat and systems concerned active and eco-tourism opportunity for a target cultural heritage, and	Duration and frequency of the impact lasting ed actions have a joint ed, as both have the same as well as cultural to eted protection and presentations.	Reversibility of the impact reversible impact on the environme ultimate goal: to boourism in the region. All sentation of the local integration of their values	Geographical scope of the impact regional mental elements ost (most of all) this provides an angible and built by the regional					
Development of joint tourism products with joint marketing management of these products	of such regional coop strengthen and present Likelihood of the impact medium  The two tourism-relat and systems concerned active and eco-tourism opportunity for a target cultural heritage, and	Duration and frequency of the impact lasting led actions have a joint as well as cultural to leted protection and presentations the wider reciping and presentations are with the wider reciping and presentations.	Reversibility of the impact reversible impact on the environme ultimate goal: to bourism in the region. All sentation of the local into	Geographical scope of the impact regional mental elements ost (most of all) this provides an angible and built by the regional					
Development of joint tourism products with joint marketing management of these products  2.2.3. Joint management of	of such regional coop strengthen and present Likelihood of the impact medium  The two tourism-relat and systems concerne active and eco-tourism opportunity for a targe cultural heritage, and population, and thus it values in forms of bott	Duration and frequency of the impact lasting ed actions have a joint ed, as both have the same as well as cultural to eted protection and presentations the wider received encourages the com-up initiatives.	Reversibility of the impact reversible impact on the environme ultimate goal: to boourism in the region. All sentation of the local integration of their values	Geographical scope of the impact regional nental elements ost (most of all) this provides an angible and built by the regional rvation of these					



Specific objective / Action	Likely positive impact on environmental system						
	Recommended measures:  • It is recommended that tourism development should not be accompanied by an increase in built-up areas.						
	Likelihood of the impact	Duration and frequency of the impact	Reversibility of the impact	Geographical scope of the impact			
3.1.1. Building up mutual trust, in particular by encouraging 'people to people' (P2P) actions	medium lasting reversible regional  Among the many possible elements of the action, the establishment and strengthening of cultural cooperations may play a significant role in the preservation of local intangible cultural heritage, while experience exchange on green urban management practices across local governments and municipalities, municpal management companies and other stakeholders primarily serves the protection of the built environment. However, due to its indirect nature, the magnitude of the effect cannot be determined.						

C) Actions with adverse effect on the built environment, landscape, settlement surroundings, and cultural heritage

None of the actions.

D) Actions potentially also causing adverse effect on the built environment, landscape, settlement surroundings, and cultural heritage

None of the actions.

#### 4.1.8. Human health, and quality of life

Overall, no actions within the Programme have been identified that would endanger the quality of life, mental and physical health of those living in the Programme area. On the contrary, implementation of majority of the planned developments is rather expected to have a positive effect in terms of both health status and quality of life.

- A) Actions not having an effect on human health and quality of life
- 3.2.1. Capacity development of border crossing management and mobility
- B) Actions with a likely positive impact on human health and quality of life



Specific objective / Action	Like	ely positive impact on e	nvironmental system							
1.1.1. Joint development,	Likelihood of the impact	Duration and frequency of the impact	Reversibility of the impact	Geographical scope of the impact						
coordination and improvement of the cross-border risk prevention and disaster management systems	low periodic, annual reversible point-like  Above all, the action may play a role in natural or antropogenic hazardous events directly endangering human life. The planned developments will improve the response capacity and speed of disaster management organizations, so that they will be able to protect more effectively than at present the health and, in extreme cases, the lives of the population under threat, as well as their quality of life via increasing the safety of their property.									
1.1.2. Joint actions aimed to reduce	Likelihood of the impact	Duration and frequency of the impact	Reversibility of the impact	Geographical scope of the impact						
the impact of climate change, addressing natural phenomena occurring as a consequence of climate change	The planned actions focus on facilitating the adaptation of sectors by vulnerable to climate change, such as water management, agricult conservation. Contribution to the improvement of the quality of life of in the area is provided by nature conservation through the maintenant.									
	Likelihood of the     Reversibility of the							Likelihood of the impact Reversibility of impact		Geographical scope of the impact
1.1.3. Joint awareness raising and educational activities on causes and consequences of climate change	community members, raising of the latter tar climate change effects play a decisive role in	lasting aims to raise awareness in relation to climate of get group is of key impo on public health, as ind this field. However, as	reversible  and train two target grouchange and adaptation the presentance in terms of the presidual decisions and before generally at awareness to no certain extent of	regional ups, farmers and to it. Awareness eventing adverse navioral patterns raising activities,						
1.2.1. Joint activities which	Likelihood of the impact	Duration and frequency of the impact	Reversibility of the impact	Geographical scope of the impact						
identify and contribute to the elimination of the cross-border pollution sources	environmental polluti surface water and gro	on, via both preventin	reversible seases and health damag ng and eliminating pollu oil. Although these effer rather indirect nature.	ition of the air,						
1.2.2. Joint initiatives for ensuring the	Likelihood of the impact	Duration and frequency of the impact	Reversibility of the impact	Geographical scope of the impact						



Specific objective / Action	Like	ely positive impact on e	environmental system				
sustainable	medium	lasting	reversible	regional			
development of natural areas	Protection of natural values, natural and semi-natural habitats, and endangered species play a fundamental role in ecosystem services maintenance, the latter being crucial for preserving the physical and mental health of the population living here. The establishment of facilities providing information on natural values, in particular educational and hiking trails that facilitate outdoor activities, further enhances the importance of the planned developments in health maintenance.						
1.2.3. Joint awareness raising	Likelihood of the impact	Duration and frequency of the impact	Reversibility of the impact	Geographical scope of the impact			
and educational activities on	low	lasting	reversible	regional			
environmental and nature protection topics in the border region	through the promotion outdoor activities. How	people's health and qual and health-conscious ct nature of the effects, i ng activities, their magni	behaviours and n line with those				
	Likelihood of the impact	Duration and frequency of the impact	Reversibility of the impact	Geographical scope of the impact			
	high	lasting	reversible	regional			
2.1. Education and lifelong learning	Although the vast majority of the actions envisaged under the specific objective do not directly affect the health status of the population, they clearly have a positive effect on the quality of life of the people living here. Increasing qualifications levels, enhancing digital literacy, and targeted mentoring of vulnerable social groups are, without exception, measures which all serve as a basis for social empowerment and thus offer a potential for a higher quality of life. Achieving a higher social status is typically accompanied by general health improvement. It should be highlighted that under the examined objective also awareness raising activities specifically on healthy lifestyle can be supported, which can obviously have a positive effect on the health status of the population.						
	Likelihood of the impact	Duration and frequency of the impact	Reversibility of the impact	Geographical scope of the impact			
22.04	low	lasting	reversible	regional			
2.2. Culture and tourism	The activities eligible under the specific objective "Culture and Tourism", as described at the previous objective, are essentially aimed at improving the quality of life and, to a lesser extent, general health conditions. The present assessment focuses primarily on the quality of life and health of the people living in the area covered by the Programme, cultural collaborations may be beneficial thereof, as tourism developments may have a positive effect primarily on visitors' mental and physical health and quality of life.						



Specific objective / Action	Likely positive impact on environmental system							
	Likelihood of the impact	Duration and frequency of the impact	Reversibility of the impact	Geographical scope of the impact				
3.1.2. Actions supporting better	medium	lasting	reversible	regional				
cooperation governance	Among the small projects supported under the current specific objective, as well as activities promoting cross-border cooperation, there are several that directly support the mental and physical health of the people living here (such as development of social and health institutions, active aging programmes), while activities threatening human health and quality of life are not included in the assessed actions of the Programme.							

#### C) Actions with adverse effect on human health and quality of life

None of the actions.

#### D) Actions potentially also causing adverse effect on human health and quality of life

None of the actions.

#### 4.1.9. Environmental consciousness

Overall, no actions within the Programme have been identified that could in any way damage the environmental consciousness level of those living in the area covered by the Programme or even its visitors. On the contrary, most of the planned developments are to raise the level of environmental consciousness either in a targeted way or as a spillover effect.

The various actions' effects on environmental consciousness are assessed in a framework being different from the above chapters. It is because this effect is the result of different processes at each and every activity.

#### A) Awareness raising actions with a direct impact on environmental consciousness

The Programme includes several environmental, nature and climate protection related awareness raising activities, all obviously, though not declared, with the primary goal to raise the environmental consciousness of the population. The actual effects depend on the quality, quantity and frequency of the programmes organized, which is impossible to estimate in advance; however, involving professionals and organizations with relevant experience and references in the implementation will do contribute to increase the environmental awareness raising impact of the initiatives. In particular, the following actions and activities of the Programme include environmental awareness raising elements:

- 1.1.3. Joint awareness raising and educational activities on causes and consequences of climate change
- 1.2.2. Joint initiatives for ensuring the sustainable development of natural areas



• 1.2.3. Joint awareness raising and educational activities on environmental and nature protection topics in the border region

#### B) Actions with an indirect impact on environmental consciousness

In addition to the above mentioned actions and activities specifically aiming at awareness raising, the Programme also includes a number of such actions which indirectly call the attention of people living in the area (or at least those affected by the given projects) on the importance of protecting environmental elements via providing information on, preserving and protecting the local environmental, natural, landscape and cultural values and heritage. This category includes the following actions of the Programme:

- 1.1.2. Joint actions aimed to reduce the impact of climate change, addressing natural phenomena occurring as a consequence of climate change
- 1.2.1. Joint activities which identify and contribute to the elimination of the cross-border pollution sources
- Actions under specific objective " 2.2. Culture and tourism"
- 3.1.1. Building up mutual trust, in particular by encouraging 'people to people' (P2P) actions
- 3.1.2 Actions supporting better cooperation governance

#### C) Actions with no effect or without an identifiebale effect on environmental consciousness

Finally, the Programme of course also includes actions that are not directly or indirectly related to formation of environmental consciousness. At the same time, even in case of these, it may arise that these also have the potential to raise the level of population's environmental consciousness to a certain extent, not to be identified (e.g. such topics may appear in trainings). The following actions fall into this category:

- 1.1.1. Joint development, coordination and improvement of the cross-border risk prevention and disaster management systems
- Actions under specific objective "2.1. Education and lifelong learning"
- 3.2.1. Capacity development of border crossing management and mobility

#### 4.2. Summary of environmental impacts

The table below summarizes the environmental impacts of each action presented in detail in Chapter 4.1.



Actions	Soil	Air	Noise, vibration	Water	Natural values	Climate	Built env., landscape	Human health	Env. con- sciousness
1.1.1. Joint development, coordination and improvement of the cross-border risk prevention and disaster management systems	0	0	0	0	0	+2	+3	+1	0
1.1.2. Joint actions aimed to reduce the impact of climate change, addressing natural phenomena occurring as a consequence of climate change	+3	0	0	+3	+3	+3	+3	+1	+1
1.1.3. Joint awareness raising and educational activities on causes and consequences of climate change	+2	0	0	+2	+2	+2	+1	+2	+3
1.2.1. Joint activities which identify and contribute to the elimination of the cross-border pollution sources	+3	+3	0	+3	+2	+1	0	+1	+1
1.2.2. Joint initiatives for ensuring the sustainable development of natural areas	+2	+1	0	+2	+3	+2	0	+2	+2
1.2.3. Joint awareness raising and educational activities on environmental and nature protection topics in the border region	+1	+2	0	+1	+2	+1	+1	+1	+3
2.1.1. Lifelong learning for social inclusion, social cohesion and environmentally sustainable and healthy digitalization	0	0	0	0	0	0	0	+2	0
2.1.2. Joint development of training, mentoring and outreach programs to combat and reverse early school leaving	0	0	0	0	0	0	0	+2	0
2.1.3. Joint development of vocational training	0	0	0	0	0	0	0	+2	0
2.2.1. Development of joint tourism products with joint marketing management of these products	-1	-1	0	-1	-1	-1	+2	+1	+1
2.2.2. Cultural cooperation	0	0	-1				+2	+1	+1
2.2.3. Joint management of information for tourism and cultural purposes	-1	-1	0	-1	-1	-1	+2	+1	+1
3.1.1. Building up mutual trust, in particular by encouraging 'people to people' (P2P) actions	0	+2	0	0	0	+2	+2	+1	+1
3.1.2. Actions supporting better cooperation governance	0	0	0	0	0	+2	0	+2	+1
3.2.1. Capacity development of border crossing management and mobility	0	+1	0	0	0	?	0	0	0



#### Legend

- positive environmental impact with a high probability
   positive environmental impact with a medium probability
- +1 positive environmental impact with a low probability
- **0** no identifieable environmental impact
- -1 negative environmental impact with a low probability
- negative environmental impact with a medium probability
- -3 negative environmental impact with a high probability
- ? direction of the environmental impact depending on the Programme implementation

Figure 8: Environmental impacts of the actions in the Programme

Based on the results of the environmental assessment performed, it can be concluded that the Programme does not contain any action, the implementation of which would result in a significant adverse effect on the status of any environmental elements or systems with high probability. On the contrary, a significant part of the interventions implemented in the frame of the Programme actions specifically aim at, directly or indirectly, to reduce the exploiation of and pressure on environmental elements and systems, as well to improve the quality of human life, harmonized with environmental interests. Actions with a positive environmental impact are mainly associated with the specific objectives "Biodiversity and Pollution Prevention" and "Adaptation to Climate Change, Risk Prevention". While some of them aim at directly reducing the anthropogenic impacts on certain environmental elements (e.g. identification of pollution sources), others contribute to the preservation or improvement of the status of environmental elements and systems by facilitating climate change adaptation. It is also forward-looking that the Programme supports the implementation of awareness raising programmes in several environmental and sustainability related topics. This statement is certainly true despite the fact that, assuming that their environmental effectiveness is also influenced by external circumstances being independent from the Programme, only moderate environmental benefits have been attributed to such actions in the evaluation.

Within the entire Programme, the possibility of potentially resulting in an increasing exploitation of and pressure on environmental elements and systems might come up in case of only one intervention, that is tourism development. It is well known that tourism can have unfavourable environmental effects, above all by raising the demand for transport, operating tourism facilities, disturbing natural, semi-natural habitats, flora and fauna. At the same time, the fact that the Programme promotes soft types of tourism, such as active and ecotourism, as well as small-scale cultural tourism, clearly suggests that the Programme's tourism development actions will not lead to a large-scale use and stress on the environmental elements and systems. However, a special attention will have to be paid on its prevention when implementing the Programme, for which several recommendations are provided by the current environmental report. Full implementation of those recommendations and their continuation in the future would ensure that no negative impact occur.

Finally, it is worth mentioning that many of the actions of the Programme are basically not related at all to the protection of environmental values. In particular, actions under the "Education and Lifelong Learning", "Cross-border institutional and civil cooperation" specific objectives fall into this category. But even in these cases, some aspects can be identified that, if only at the local level or in a very indirect way, can be related to the preservation of environmental elements and systems (e.g. reduced traffic congestion at border crossings results in improved local air quality; a higher qualification level helps to spread environmentally conscious behaviour patterns).



Considering the expected extent of impacts driven by the Programme on various environmental elements and systems, it can be determined that **nature seems to be the most positively affected**. The Programme also provides significant incentives for the protection of cultural heritage, in particular intangible cultural heritage, and for effective climate change adaptation. By implementing the Programme, the least progress is expected in the field of air pollution, as well as noise and vibration exposure prevention, which is, however, partly couneracted by the fact that these pressures are not considered to be significant in the area covered by the Programme.



# 5. RECOMMENDED MEASURES TO PROTECT ENVIRONMENT, GUIDELINES FOR LOWER HIERARCHY LEVELS

As stated in the previous chapter, the implementation of the Programme is not expected to lead to a significant deterioration of the state of the environment, on the contrary, it will help to resolve and mitigate many existing environmental conflicts. Nevertheless, the implementation manner of the Programme plays a key role in achieving the positive environmental impacts. The following is a summary of our recommendations in this regard, grouped according to the specific objectives of the Programme (justification of recommendations is provided in Chapter 4.1).

Specific objective	Recommended measures
1.1. Climate change adaptation, risk prevention	<ul> <li>To protect arable land, it is recommended that surface water retention projects should pereferably (but not exclusively) cover occasional or permanent flooding of soils of poor quality. In this context it is essential that the use of arable land for water management should be prepared by a comparative assessment of local economic depreciation and the economic value added or other public benefits in the environmentand should only be implemented where there is a clear overall value added.</li> <li>It is recommended that during Programme implementation a priority should be given to those solutions that, in addition to climate change adaptation contribution, also result in the mitigation of greenhouse gas emissions (e.g. agricultural practices that increase the organic matter content of soils).</li> <li>It is important that climate adaptation related developments within all affected sectors should fit to the traditional landscape conditions, and strive for their preservation and possible revitalization (e.g. maintenance and establishment of agroforestry systems in agricultural adaptation).</li> </ul>
1.2. Biodiversity and reduced pollution	<ul> <li>In addition to the reduction of microplastics in natural waters, it is also appropriate to carry out pollutant assessment in case of drinking water supply. If necessary, supporting technical interventions is recommended as well.</li> <li>One-off decontamination interventions are not sufficient to ensure lasting impact. Once the contamination sources have been identified, it is necessary to prevent further contamination.</li> <li>Priority has to be given for revitalization and establishment of habitats and plant associations (coastal strips, wetlands, shelter belts, etc.) related to surface waters and agricultural areas should be given priority. Development of these habitats also serves the purposes of other interventions.</li> <li>Besides focusing on native species in the programme implementation, it is also advised to support the protection and introduction of those from neighbouring geographical regions which are able to adapt to climatic conditions expected in the future, can potentially reach the target areas by natural dispersal, but are not able to spread in the cultivated area due to human constraints. Only the planting of species which have been identified by scientific risk analysis as unsuitable for aggressive invasive spread can be supported.</li> </ul>
2.1. Education and lifelong learning	-



Specific objective	Recommended measures
2.2. Culture and tourism	<ul> <li>Significant pressures on soils can be prevented by controlling pedestrian and car traffic of visitors.</li> <li>When developing tourism infrastructure, efforts should be made to fully implement energy efficiency aspects, to increase the use of renewable energy, to give preference to low-emission modes of transport (e.g. enabling public transport access, to encourage cycling between attractions).</li> <li>Development of coastal infrastructural elements of water tourism should be avoided at protected or sensitive natural areas.</li> <li>Events should be organized in accordance with noise protection aspects, efforts should be made not to schedule louder events for the night, to choose locations farther from residential areas, as well as from protected areas or areas with natural values, and to previously consult with affected community members.</li> <li>It is recommended that tourism development should not be accompanied by an increase in built-up areas.</li> </ul>
3.1 Harmonious neighbourly relations through cooperation	-
3.2 Border crossing management	Should a new border crossing point be established or an existing one be extended, the related decision should be made on the basis of current and future modeled traffic data for the road sections concerned, in order to avoid an increase in road traffic and thus GHG emissions from transport in the overall area.



#### 6. ASSESSMENT OF THE MONITORING SYSTEM

The primary goal of the Programme's monitoring system is to record the scope of jointly implemented activities, regardless of the development area of activities. In view of this, the current indicators assigned to the Programme objectives are not suitable for measuring the impact of the implemented grants on the environment or sustainability, neither for monitoring many other significant horizontal objectives (e.g. gender equality). Opportunity for assessment and evaluation of the changes in environmental status induced by the Programme is provided by country-level monitoring systems operated by various national bodies in both participating countries. Spatial breakdown of the data recorded in these does not always allow a precise identification of the impacts attributable to the Programme. At the same time, their indisputable advantage is collecting and registrating data on the basis of a professionally sound, uniform methodology.

Based on the above, it is not considered appropriate to establish an independent monitoring system within the framework of the Programme to register environmental and sustainability aspects. At the same time, it is essential to establish a register of the main characteristics of environmentally relevant developments, offering an opportunity to easier to assign those data available in national databases to the Programme developments. These indicators are needed for developments under the "Climate change adaptation, risk prevention", "Biodiversity and reduced pollution" and "Culture and tourism" objectives, most of which referring to the characteristics of the area affected by the development. In view of all this, it is considered that in the framework of the interim or ex-post evaluation of the Programme, the impact of the implemented developments on environmental elements will be detectable. Indicators recommended to be collected and recorded:

- exact location and extent of areas affected by a development, in ha or m<sup>2</sup> depending on the project
- land use classification of areas affected by a development, identification of potentially affected protected natural areas and Natura2000 areas;
- extent urban green spaces established, in ha, if relevant)
- area of the paved surfaces, in m<sup>2</sup>, if relevant)
- number of implemented cultural or tourist events, day / year, if relevant



#### 7. Non-technical summary

#### Main characteristics of Programme

The cooperation area of the Interreg VI-A IPA Hungary Serbia for the period 2021-2027 (hereinafter: Programm) covers a territory of 34 335 km<sup>2</sup>, homes for 2,76 million citizens.

The analysed area of the Programme on the Serbian side includes the following 7 districts, equivalent to NUTS 3 regions ('οκργr', Romanised: 'okrug'), of the Autonomous Province of Vojvodina:

- RS121 Zapadnobački upravni okrug (West Bačka)
- RS122 Južnobanatski upravni okrug (South Banat)
- RS123 Južnobački upravni okrug (South Bačka)
- RS124 Severnobanatski upravni okrug (North Banat)
- RS125 Severnobački upravni okrug (North Bačka)
- RS126 Srednjobanatski upravni okrug (Central Banat)
- RS127 Sremski upravni okrug (Srem)



The analysed territory of the Programme (Source: Territorial analysis prepared by CESCI, 2020.)

The analysed area of the Programme on the Hungarian side includes the following 2 NUTS 3 regions ('megye'):

- HU331 Bács-Kiskun megye (Bács-Kiskun county)
- HU333 Csongrád-Csanád megye (Csongrád-Csanád county)

#### Main objectives and actions of the Programme are as follows:

Priority	Specific Objective	Action
	1.1 Climate change adaptation, risk prevention (SO 2.4)	1.1.1 Joint development, coordination and improvement of the cross-border risk prevention and disaster management systems
		1.1.2 Joint actions aimed to reduce the impact of climate change, addressing natural phenomena occurring as a consequence of climate change
1. A greener		1.1.3 Joint awareness raising and educational activities on causes and consequences of climate change
Region	1.2 Biodiversity and reduced pollution (SO 2.7)	1.2.1 Joint activities which identify and contribute to the elimination of the cross-border pollution sources
		1.2.2 Joint initiatives for ensuring the sustainable development of natural areas
		1.2.3 Joint awareness raising and educational activities on environmental and nature protection topics in the border region



Priority	Specific Objective	Action			
	2.1 Education and	2.1.1 Lifelong learning for social inclusion, social cohesion and environmentally sustainable and healthy digitalization			
2 Enhancing	lifelong learning (SO 4.2)	2.1.2 Joint development of training, mentoring and outreach programs to combat and reverse early school leaving			
2. Enhancing the human		2.1.3 Joint development of vocational training			
and cultural values		2.2.1 Development of joint tourism products with joint marketing management of these products			
	2.2 Culture and tourism (SO 4.6)	2.2.2 Cultural cooperation			
	,	2.2.3 Joint management of information for tourism and cultural purposes			
	3.1 Harmonious neighbourly	3.1.1 Building up mutual trust, in particular by encouraging 'people to people' (P2P) actions			
3. Cross- border institutional and civil	relations through cooperation (Better cooperation governance, ISO1)	3.1.2 Actions supporting better cooperation governance			
cooperation	3.2 Border crossing management (A safer and more secure Europe, ISO2)	3.2.1 Capacity development of border crossing management and mobility			

Current environmental conflicts and problems in programme area and the likely evolution thereof without implementation of the programme

Based on the situation analysis, the following main environmental conflicts and challenges can be identified in the programme area:

- The water regime of the main rivers is very variable: floods and water scarcity are serious problems.
- The levels of arsenic in some of the water catchments cause problems. According to the water aquifer geochemical layers, the arsenic is of natural origin. Drinking water supplies are contaminated with arsenic in more than 100 settlements on the Hungarian side of the programme area, and this problem is present on the Serbian territories close to the border as well. The amount of arsenic in produced drinking water in the artesian waters of the region exceeds the European threshold of 10.0  $\mu$ g/l. There is a high amount of methane, iron, manganese, ammonium, and boron components of a natural origin, just like the arsenic in some of the water resources as well, which causes problems.
- The quality of drinking water in Vojvodina AP is unsatisfactory, they are using groundwater for water supply. These groundwaters contain more arsenic, ammonia, organic matters, borate, sodium, iron, and manganese than allowed.
- A small number of local governments in the Republic of Serbia have a municipal wastewater treatment plant, with the largest cities (Belgrade, Novi Sad and Nis) discharging untreated wastewater to recipients.



- Low share of natural areas, unfavourable processes observed on the remaining natural areas (e.g. drying out wetlands). Degradation and transformation of vegetation, spreading of invasive alien species due to the climate change and human activities of the past few decades.
- Aridification (e.g. droughts, forest fires, decreasing groundwater level and deteriorating quality) affecting the cross-border natural environment, natural resources, and agricultural, horticultural and forestry production bases. Growing production costs and risks to economic activities heavily relying on climate conditions turning increasingly unfavourable because of above average vulnerability to climate change.
- Increasing frequency and intensity of hydrological (e.g. flooding, inland water) and extreme
  meteorological phenomena (e.g. sudden downpours, storms, hails). Need for better
  harmonised water management and water protection.

A lack of implementation of the Programme might cause effects of different orientation on the state of the environmental elements and systems.

- A lack of implementing the actions explicitly addressing environmental challenges (under specific objectives "Climate change adaptation, risk prevention" and "Biodiversity and reduced pollution") may result in the persistence or possible escalation of existing environmental conflicts. Due to the fact that the Programme's environment-focussed actions contribute the most to the preservation of natural and semi-natural habitats, and biodiversity, as well as to the adaptation to the more and more extreme climatic conditions, the lack of planned developments would primarily have an adverse effect on the vulnerability of sectors particularly exposed to climate change (such as water management, agriculture, forestry).
- Contrary to the above, the absence of actions with an environmental risk, limited to tourism development within the Programme, would logically avoid environmental pressures arising from this activity. However, due to the extremely low level of associated environmental risks (see Chapter 4.1 for details), the planned development of tourism is unlikely to have a significant impact on the state of the environment, i.e. the absence of these elements of the Programme would not result in significant environmental benefits.

#### Likely environmental effects of programme implementation

Based on the results of the environmental assessment performed, it can be concluded that the Programme does not contain any action, the implementation of which would result in a significant adverse effect on the status of any environmental elements or systems with high probability. On the contrary, a significant part of the interventions implemented in the frame of the Programme actions specifically aim at, directly or indirectly, to reduce the exploiation of and pressure on environmental elements and systems, as well to improve the quality of human life, harmonized with environmental interests. Actions with a positive environmental impact are mainly associated with the specific objectives "Biodiversity and Pollution Prevention" and "Adaptation to Climate Change, Risk Prevention". While some of them aim at directly reducing the anthropogenic impacts on certain environmental elements (e.g. identification of pollution sources), others contribute to the preservation or improvement of the status of environmental elements and systems by facilitating climate change adaptation. It is also forward-looking that the Programme supports the implementation of awareness raising programmes in several environmental and sustainability related topics. This statement is certainly true despite the fact that, assuming that their environmental effectiveness is also influenced



by external circumstances being independent from the Programme, only moderate environmental benefits have been attributed to such actions in the evaluation.

Within the entire Programme, the possibility of potentially resulting in an increasing exploitation of and pressure on environmental elements and systems might come up in case of only one intervention, that is tourism development. It is well known that tourism can have unfavourable environmental effects, above all by raising the demand for transport, operating tourism facilities, disturbing natural, semi-natural habitats, flora and fauna. At the same time, the fact that the Programme promotes soft types of tourism, such as active and ecotourism, as well as small-scale cultural tourism, clearly suggests that the Programme's tourism development actions will not lead to a large-scale use and stress on the environmental elements and systems. However, a special attention will have to be paid on its prevention when implementing the Programme, for which several recommendations are provided by the current environmental report Full implementation of those recommendations and their continuation in the future would ensure that no negative impact occur.

Finally, it is worth mentioning that many of the actions of the Programme are basically not related at all to the protection of environmental values. In particular, actions under the "Education and Lifelong Learning", "Better Governance" and "Safer Europe" objectives fall into this category. But even in these cases, some aspects can be identified that, if only at the local level or in a very indirect way, can be related to the preservation of environmental elements and systems (e.g. reduced traffic congestion at border crossings results in improved local air quality; a higher qualification level helps to spread environmentally conscious behaviour patterns).

Considering the expected extent of impacts driven by the Programme on various environmental elements and systems, it can be determined that **wildlife seems to be the most positively affected**. The Programme also provides significant incentives for the protection of cultural heritage, in particular intangible cultural heritage, and for effective climate change adaptation. By implementing the Programme, the least progress is expected in the field of air pollution, as well as noise and vibration exposure prevention, which is, however, partly couneracted by the fact that these pressures are not considered to be significant in the area covered by the Programme.

The table below summarizes the environmental impacts of each action presented in detail in the environmental report.

Actions	Soil	Air	Noise, vibration	Water	Natural values	Climate	Built env., Iandscape	Human health	Env. con- sciousness
1.1.1. Joint development, coordination and improvement of the cross-border risk prevention and disaster management systems	0	0	0	0	0	+2	+3	+1	0
1.1.2. Joint actions aimed to reduce the impact of climate change, addressing natural phenomena occurring as a consequence of climate change	+3	0	0	+3	+3	+3	+3	+1	+1



Actions	Soil	Air	Noise, vibration	Water	Natural values	Climate	Built env., landscape	Human health	Env. con- sciousness
1.1.3. Joint awareness raising and educational activities on causes and consequences of climate change	+2	0	0	+2	+2	+2	+1	+2	+3
1.2.1. Joint activities which identify and contribute to the elimination of the cross-border pollution sources	+3	+3	0	+3	+2	+1	0	+1	+1
1.2.2. Joint initiatives for ensuring the sustainable development of natural areas	+2	+1	0	+2	+3	+2	0	+2	+2
1.2.3. Joint awareness raising and educational activities on environmental and nature protection topics in the border region	+1	+2	0	+1	+2	+1	+1	+1	+3
2.1.1. Lifelong learning for social inclusion, social cohesion and environmentally sustainable and healthy digitalization	0	0	0	0	0	0	0	+2	0
2.1.2. Joint development of training, mentoring and outreach programs to combat and reverse early school leaving	0	0	0	0	0	0	0	+2	0
2.1.3. Joint development of vocational training	0	0	0	0	0	0	0	+2	0
2.2.1. Development of joint tourism products with joint marketing management of these products	-1	-1	0	-1	-1	-1	+2	+1	+1
2.2.2. Cultural cooperation	0	0	-1				+2	+1	+1
2.2.3. Joint management of information for tourism and cultural purposes	-1	-1	0	-1	-1	-1	+2	+1	+1
3.1.1. Building up mutual trust, in particular by encouraging 'people to people' (P2P) actions	0	+2	0	0	0	+2	+2	+1	+1
3.1.2. Actions supporting better cooperation governance	0	0	0	0	0	+2	0	+2	+1
3.2.1. Capacity development of border crossing management and mobility	0	+1	0	0	0	?	0	0	0

#### Legend

+3 positive environmental impact with a high probability

+2 positive environmental impact with a medium probability

+1 positive environmental impact with a low probability

**0** no identifieable environmental impact

-1 negative environmental impact with a low probability

-2 negative environmental impact with a medium probability

-3 negative environmental impact with a high probability

? direction of the environmental impact depending on the Programme implementation



#### Recommended measures to protect environment, guidelines for lower hierarchy levels

As stated in the previous chapter, the implementation of the Programme is not expected to lead to a significant deterioration of the state of the environment, on the contrary, it will help to resolve and mitigate many existing environmental conflicts. Nevertheless, the implementation manner of the Programme plays a key role in achieving the positive environmental impacts. The following is a summary of our recommendations in this regard, grouped according to the specific objectives of the Programme (justification of recommendations is provided in Chapter 4.1).

Specific objective	Recommended measures
1.1. Climate change adaptation, risk prevention	<ul> <li>To protect arable land, it is recommended that surface water retention projects should cover preferably (but not exclusively) occasional or permanent flooding of soils of poor quality. In this context ilt is essential that the use of arable land for water management should be prepared by a comparative assessment of local economic depreciation and the economic value added or other public benefits in the environmentand should only be implemented where there is a clear overall value added.</li> <li>It is recommended that during Programme implementation a priority should be given to those solutions that, in addition to climate change adaptation contribution, also result in the mitigation of greenhouse gas emissions (e.g. agricultural practices that increase the organic matter content of soils).</li> <li>It is important that climate adaptation related developments within all affected sectors should fit to the traditional landscape conditions, and strive for their preservation and possible revitalization (e.g. maintenance and establishment of agroforestry systems in agricultural adaptation).</li> </ul>
1.2. Biodiversity and reduced pollution	<ul> <li>In addition to the reduction of microplastics in natural waters, it is also appropriate to carry out pollutant assessment in case of drinking water supply. If necessary, supporting technical interventions is recommended as well.</li> <li>One-off decontamination interventions are not sufficient to ensure lasting impact. Once the contamination sources have been identified, it is necessary to prevent further contamination.</li> <li>Priority has to be given for revitalization and establishment of habitats and plant associations (coastal strips, wetlands, shelter belts, etc.) related to surface waters and agricultural areas should be given priority. Development of these habitats also serves the purposes of other interventions.</li> <li>Besides focusing on native species, it is also advised to support the protection and introduction of those from neighbouring geographical regions which are able to adapt to climatic conditions expected in the future, can potentially reach the target areas by natural dispersal, but are not able to spread in the cultivated area due to human constraints. Only the planting of specieswhich have been identified by scientific risk analysis as unsuitable for aggressive invasive spread can be supported.</li> </ul>
2.1. Education and lifelong learning	-
2.2. Culture and tourism	• Significant pressures on soils can be prevented by controlling pedestrian and car traffic of visitors.
	<ul> <li>When developing tourism infrastructure, efforts should be made to fully implement energy efficiency aspects, to increase the use of renewable energy, to</li> </ul>



Specific objective	Recommended measures
	<ul> <li>give preference to low-emission modes of transport (e.g. enabling public transport access, to encourage cycling between attractions).</li> <li>Development of coastal infrastructural elements of water tourism should be avoided at protected or sensitive natural areas.</li> <li>Events should be organized in accordance with noise protection aspects, efforts should be made not to schedule louder events for the night, to choose locations farther from residential areas, as well as from protected areas or areas with natural values, and to previously consult with affected community members.</li> <li>It is recommended that tourism development should not be accompanied by an increase in built-up areas.</li> </ul>
3.1 Harmonious neighbourly relations through cooperation	-
3.2 Border crossing management	Should a new border crossing point be established or an existing one be extended, the related decision should be made on the basis of current and future modeled traffic data for the road sections concerned, in order to avoid an increase in road traffic and thus GHG emissions from transport in the overall area.

Furthermore, it is recommended to establish a register of the main characteristics of environmentally relevant developments, offering an opportunity to easier to assign those data available in national environmental databases to the Programme developments. These indicators are needed for developments under the "Climate change adaptation, risk prevention", "Biodiversity and reduced pollution" and "Culture and tourism" objectives, most of which referring to the characteristics of the area affected by the development. In view of all this, it is considered that in the framework of the interim or ex-post evaluation of the Programme, the impact of the implemented developments on environmental elements will be detectable. Indicators recommended to be collected and recorded: exact location and extent of areas affected by a development, in ha or m² depending on the project

- land use classification of areas affected by a development, identification of potentially affected protected natural areas and Natura2000 areas;
- extent urban green spaces established, in ha (if relevant)
- area of the paved surfaces, in m<sup>2</sup> (if relevant)
- number of implemented cultural or tourist events, day / year, (if relevant)



### ANNEX I.: COMMENTS RECEIVED TO THE DRAFT VERSION OF THE ENVIRONMENTAL REPORT

Organisation	Comment	Response
Government Office of Bács- Kiskun County Department of Environment Protection, Nature Protection and Waste Management	Our authority has no objections to the draft Environmental Assessment Report of the Cross-border Cooperation Programme 2021-2027 Hungary-Serbia from the point of view of landscape and nature protection, environmental protection and waste management.	No response required
Government Office Csongrád- Csanád County Department of Agriculture Plant and Soil Protection Unit	The Soil Protection Authority does not raise any objections to the document entitled Draft Environmental Assessment Report for the Strategic Environmental Assessment of the Cross-border Cooperation <b>Organisation</b> Programme between Hungary and Serbia for the programming period 2021-2027, prepared by GrantsEurope Consulting Ltd. on 21 July 2021, and accepts the Environmental Assessment Report.	No response required
Government Office Csongrád- Csanád County Department of Environmental Protection, Nature Conservation and Waste Management Environmental Protection and Nature Conservation Unit	The Authority has no suggestions or comments on the submitted documentation.	No response required
Government Office Csongrád- Csanád County Department of Public Health	The Department of Public Health of the Csongrád-Csanád County Government Office, having examined the draft environmental assessment report on the Hungary-Serbia Cross-border Cooperation Programme for the programming period 2021-2027 submitted for comments, concluded that the draft meets the public health criteria, and therefore the Public Health Authority has no objections or comments.	No response required



Organisation	Comment	Response
Government Office of Bács- Kiskun County Department of Agriculture Forestry Unit	Plans and visions for the creation of forests, green spaces, tree-lined areas, etc., are supported by the forestry authority. However, proposals for changes that would reduce the area of existing forest stands are generally not acceptable to the authority.	The comment is consistent with the findings and recommendations of the Environmental Report.
Directorate for Disaster  Management of Bács-Kiskun  County	We do not have any comments, additions, or suggestions to the consultation version of the "Draft Environmental Assessment Report" prepared by Grants Europe Consulting Ltd. for the Programme, we accept it.	No response required
Deputy Director's Organisation	In the Strategic Environmental Assessment, I propose to include Act CXXVIII of 2011 on Disaster Management and the Amendment of Certain Related Acts and Government Decree 219/2011 (X. 20.) on the Control of Major Accidents involving Hazardous Substances, as well as Directive 2012/18/EU on the management of major-accident hazards involving dangerous substances and amending and subsequently repealing Council Directive 96/82/EC. In addition, it is proposed to include the consideration of the duties related to the control of major-accident hazards involving dangerous substances in the case of planned developments in the designated hazard zone around establishments dealing with dangerous substances.	The Environmental Report does not include a list of specific legislation and the need to enforce the rules required by it, as it treats it as evidence.
Directorate for Disaster Management Csongrád-Csanád County Department of Disaster	The expected positive environmental impacts and synergies between the measures under the Programme will contribute to the achievement of the environmental objectives and to the improvement of living conditions and quality of life.	The comment is consistent with the findings and recommendations of the Environmental Report.
Management Authority	The Programme also includes water management actions that can improve the status of surface and groundwater. Minor negative impacts can be predicted only for actions related to water tourism, but their magnitude is negligible and manageable.	
	For the measures presented in the Programme, an improvement in the quantitative status of surface water is expected within the area concerned, but a transboundary impact is unlikely, given that no significant increase in	



Organisation	Comment	Response
	abstraction from the river is expected, nor will there be any significant change in the increase in discharge to the river.	
	We also propose to include the promotion of water-saving agricultural practices in the Programme.	
	With regard to surface water and groundwater, the Programme has adequately identified drought and negative spatial water balance as a problem to be addressed and has also prioritised the problem among the measures.	
Government Office Csongrád- Csanád County Chief Architect's Office	I agree with the proposals on traditional landscape management in Chapter 5, in particular the proposals to preserve the farm settlement structure and landscape character.	No response required
	2.2 Culture and tourism proposals should emphasise the need to avoid increasing new built areas.	The recommendation mentioned in the comment has been amended as requested.
	I raise no objections to the other findings of the environmental assessment.	No response required
Kiskunság National Park Directorate	In the opinion of the Kiskunság National Park Directorate, the first point of the recommended measures in point 1.1 of the table in Chapter 5 of the Environmental Assessment Report ("only temporary or permanent flooding of low-quality soils should be allowed in order to protect the soil") deserves further clarification.	The recommendations mentioned in the comment has been amended as requested.
	Instead of using "only" low-quality soils, it is proposed that the proposal should be formulated in such a way that the use of arable land for water resource management should be prepared by a comparative assessment of the local economic value loss and the economic value added or other public benefit in the environment, and should be implemented in the case of a clear overall value increase.	



Organisation	Comment	Response
	The Kiskunság National Park Directorate agrees with the fourth proposal discussed in Table 1.2, with to the following two important restrictive conditions:	The recommendation mentioned in the comment has been amended as requested.
	- In particular, support will be given to the planting of species (e.g. woody tree species) from neighbouring geographical regions that have favourable environmental requirements for adaptation to climate change, can potentially reach the target areas by natural dispersal, but are not able to spread in the cultivated area due to human constraints.	
	- The introduction of non-native species should be preceded by a detailed preliminary analysis of their potential invasive properties, and only those species that have been identified by a scientifically rigorous risk analysis as unsuitable for aggressive invasive spread should be supported. The risk of introducing new invasive species that spread aggressively should not be taken either from an economic point of view (they may become dangerous agricultural weeds or pests) or from a biodiversity conservation point of view, and EU legislation on invasive species also places considerable emphasis on prevention.	
	It is recommended that the issue of light pollution should also be addressed in the Report, as for example, illuminated waterfront plazas, street lighting, etc. cause heavy light pollution and affect wildlife.	At the level of mention, the importance of light pollution has been added to the Environmental Report. However, it should be noted that it is not possible to justify support for investments involving light pollution under the Programme.